## CITY OF DETROIT BROWNFIELD REDEVELOPMENT AUTHORITY

### BROWNFIELD PLAN FOR THE FORMER AMC HEADQUARTERS REDEVELOPMENT PROJECT AT 14250 PLYMOUTH ROAD

March 28, 2022

#### Prepared by:

Northpoint Development 4825 NW 41st Street, Suite 500 Riverside, MO 64150 Contact Person: Tim Conder Phone: (313) 319 4641

Phone: (313) 319.4641 tconder@northpointkc.com

Warner Norcross + Judd LLP 1500 Warner Building 150 Ottawa Avenue NW Grand Rapids, Michigan 49503 Contact Person: Jared T. Belka

Phone: (616) 752-2447 jbelka@wnj.com

#### CITY OF DETROIT BROWNFIELD REDEVELOPMENT AUTHORITY AMENDED AND RESTATED BROWNFIELD PLAN

#### TABLE OF CONTENTS

I.	INTRODUCTION	I-1
II.	GENERAL PROVISIONS	
	A. Description of Eligible Property	II-2
	B. Basis of Eligibility	II-2
	C. Summary of Eligible Activities	II-2
	D. Estimate of Captured Taxable Value and Tax Increment Revenues; Impact of Tax Increment Financing on Taxing Jurisdictions	II-4
	E. Plan of Financing; Maximum Amount Of Indebtedness	II-5
	F. Duration of Plan	II-5
	G. Effective Date of Inclusion	II-6
	H. Displacement/Relocation of Individuals On Eligible Property	II-6
	I. Local Brownfield Revolving Fund (LBRF)	II-6
	J. Brownfield Redevelopment Fund	II-6
	K. Owners Obligations, Representations and Warrants	II-7
III.	ATTACHMENTS	
	A. Site Map	A-1-2
	B. Legal Descriptions	B-1
	C. Project Description	C-1
	D. Supportive Letters	D-1

E. Estimated Cost of Eligible Activities	E-1
F. TIF Tables	F-1-3
G. Environmental Documents	G-1
H. Incentives Chart	H-1

#### I. INTRODUCTION

In order to promote the revitalization of environmentally distressed and blighted areas within the boundaries of the City of Detroit, Michigan (the "City"), the City has established the City of Detroit Brownfield Redevelopment Authority (the "DBRA") pursuant to Michigan Public Act 381 of 1996, as amended ("Act 381").

The primary purpose of this Brownfield Plan ("Plan") is to address, among other things, the scope of the project, the eligible activities, and eligible investments. This Plan will promote the redevelopment of and private investment in certain "brownfield" properties within the City. Inclusion of property within this Plan will facilitate financing of environmental response and other eligible activities at eligible properties, and will also provide tax incentives to eligible taxpayers willing to invest in revitalization of eligible sites, commonly referred to as "brownfields." By facilitating redevelopment of brownfield properties, this Plan is intended to promote economic growth for the benefit of the residents of the City and all taxing units located within and benefited by the DBRA.

This Plan is intended to apply to the eligible property identified in this Plan and, if tax increment revenues are proposed to be captured from that eligible property, to identify and authorize the eligible activities to be funded by such tax increment revenues.

This Plan is intended to be a living document, which may be modified or amended in accordance with the requirements of Act 381, as necessary to achieve the purposes of Act 381. A subsequent change to the identification or designation of a developer after approval of this Plan by the governing body (as defined by Act 381) shall not necessitate an amendment to this Plan, affect the application of this Plan to the eligible property or impair the rights available to the DBRA under this Plan. The applicable sections of Act 381 are noted throughout the Plan for reference purposes.

This Plan describes the project to be completed (see Attachment C) and contains all of the information required by Section 13(2) of Act 381.

#### II. GENERAL PROVISIONS

A. Description of the Eligible Property (Section 13 (2)(h)) and the Project
The eligible property subject to this Plan are comprised of forty-one (41) parcels and are located at the following addresses:

Address	Parcel ID	Owner	Qualification
14250 Plymouth	22006074.001	City of Detroit	Facility
Road			
14306 Fullerton	22006735.	City of Datroit Dⅅ	Facility
Avenue		City of Detroit Pⅅ	
14310 Fullerton	22036580.	Detroit Land Bank	Adjacent &
Avenue		Authority	contiguous
12092 Hubbell	22038858.	Detroit Land Bank	Blighted
Avenue		Authority	
12200 Hubbell	22038860.	Detroit Land Bank	Blighted
Avenue		Authority	
12230 Hubbell	22038861.	Detroit Land Bank	Blighted
Avenue		Authority	
12240 Hubbell	22038862.001	Detroit Land Bank	Blighted
Avenue		Authority	
12250 Hubbell	22038863.001	Detroit Land Bank	Blighted
Avenue		Authority	
12252 Hubbell	22038862.002L	Detroit Land Bank	Blighted
Avenue		Authority	
12264 Hubbell	22038863.002L	Detroit Land Bank	Blighted
Avenue		Authority	
12270 Hubbell	22038864.	Detroit Land Bank	Blighted
Avenue		Authority	
12272 Hubbell	22038865.001	Ali Ftouni (under contract)	Adjacent &
Avenue			contiguous
12274 Hubbell	22038865.002L	Ali Ftouni (under contract)	Adjacent &
Avenue			contiguous
12400 Hubbell	22038866-9	Detroit Land Bank	Blighted
Avenue		Authority	
11675 Mark Twain	22037444-59	City of Detroit Brownfield	Adjacent &
Street		Redevelopment Authority	contiguous
12245 Mark Twain	22037438-43	City of Detroit	Adjacent &
Street			contiguous
12300 Mark Twain	22006074.002	City of Detroit	Adjacent &
Street			contiguous
12310 Mark Twain	22006074.003	City of Detroit	Adjacent &
Street			contiguous
12311 Mark Twain	22038870-3	City of Detroit Pⅅ	Facility
Street			
12603 Mark Twain	22037437.	Detroit Land Bank	Blighted
Street		Authority	
12610 Mark Twain	22036581.	Detroit Land Bank	Blighted or
Street		Authority	Adjacent &
			contiguous

Address	Parcel ID	Owner	Qualification
12617 Mark Twain	22037436.	Detroit Land Bank	Blighted
Street		Authority	
12619 Mark Twain	22037435.	Detroit Land Bank	Blighted
Street		Authority	
12625 Mark Twain	22037434.	Detroit Land Bank	Blighted
Street		Authority	
12638 Mark Twain	22036585.	Detroit Land Bank	Blighted or
Street		Authority	Adjacent &
		•	contiguous
12639 Mark Twain	22037433.001	Detroit Land Bank	Blighted
Street		Authority	
12644 Mark Twain	22036586-97	Detroit Land Bank	Blighted or
Street		Authority	Adjacent &
		•	contiguous
12101 Strathmoor	22038551-2	Detroit Land Bank	Blighted
Street		Authority	
12111 Strathmoor	22038550.	Detroit Land Bank	Blighted
Street		Authority	
12121 Strathmoor	22038549.	Detroit Land Bank	Blighted
Street		Authority	
12187 Strathmoor	22038546.	Detroit Land Bank	Blighted
Street		Authority	
12201 Strathmoor	22038545.	City of Detroit Pⅅ	Adjacent &
Street			contiguous
12233 Strathmoor	22038544.	City of Detroit Pⅅ	Adjacent &
Street			contiguous
12241 Strathmoor	22038543.002L	Muyideen & Wosilat	Adjacent &
Street		Ibiyemi (under contract)	contiguous
12243 Strathmoor	22038543.001	Muyideen & Wosilat	Adjacent &
Street		Ibiyemi (under contract)	contiguous
12251 Strathmoor	22038542.003L	Detroit Land Bank	Adjacent &
Street		Authority	contiguous
12261 Strathmoor	22038542.002	Stephen Antonio Cardeia	Adjacent &
Street		Jenkins (under contract)	contiguous
12269 Strathmoor	22038542.001	Detroit Land Bank	Adjacent &
Street		Authority	contiguous
12400 Strathmoor	22038877.	City of Detroit Pⅅ	Facility
Street			
12600 Strathmoor	22037698.	Detroit Land Bank	Blighted
Street	22025 (00 510	Authority	DU 1
12610 Strathmoor	22037699-710	Detroit Land Bank	Blighted
Street		Authority	

The 14250 Plymouth, 12400 Strathmoor, 14306 Fullerton and 12311 Mark Twain parcels are each considered a "facility" as defined by Act 381, Section 2 and Part 201 of the Natural Resources and Environmental Protection Act, 451 P.A. 1994, as amended ("Act 451") and the remaining parcels are with blighted (land bank owned) or adjacent and contiguous to the "facility" or blighted parcels and redevelopment of the parcels is expected to increase the parcels' taxable value. The 14250 Plymouth and 12400 Strathmoor parcels are also considered a "site" as defined by Part 201 and 213 of Act 451 and the parcels are intended to be combined with the other parcels. The 14250 Plymouth parcel is the site of the former American Motors Corporation Headquarters that was closed in the 2010s and has been vacant since that time. The aforementioned parcels, including any active and abandoned right of ways, and all new tangible personal property located thereon will comprise the eligible property and is collectively referred to herein as the "Property."

Attachment A includes a site map of the Property. The Property, containing approximately 50 acres, is located in the City of Detroit, bounded by Fullerton Avenue to the north, Hubbell Avenue, Strathmoor Street and Mark Twain Street to the east, and Plymouth Road to the south. Attachment B provides the individual legal descriptions for the Property.

Northpoint Development, LLC ("Developer") is the project developer. Developer intends to prepare the Property for the construction of one of the two following proposed building options, depending on prospective tenants. The first option includes two (2) buildings consisting of one (1) approximately 513,000 square foot building and one (1) approximately 215,000 square foot building that would house warehousing and light-assembly industrial tenants (the "Option A"). The second option includes one (1) approximately 761,000 square foot building that would house warehousing and light-assembly industrial tenants (the "Option B"). Option A and Option B are individually and collectively referred to as the "Project."

The Project description provided herein is a summary of the proposed development at the time of the adoption of this Plan. The actual development may vary from the project description provided herein, without necessitating an amendment to this Plan, so long as such variations are not material and/or arise as a result of changes in market and/or financing conditions affecting the Project and/or are related to the addition or immaterial removal of amenities to the Project. All material changes, as determined by DBRA in its sole discretion, to the project description are subject to the approval of the DBRA staff and shall be consistent with the overall nature of the proposed development, its proposed public purpose, and the purposes of Act 381.

Attachment C provides a detailed description of the Project to be completed at the Property and Attachment D includes letters of support for the Project.

#### B. Basis of Eligibility (Section 13 (2)(h) and Section 2 (p))

The 14250 Plymouth, 12400 Strathmoor, 14306 Fullerton and 12311 Mark Twain parcels were determined to be "eligible property" as defined by Act 381, Section 2, because they: (a) were previously utilized for an industrial, commercial or residential purpose; (b) are located within the City of Detroit, a qualified local governmental unit; and (c) were determined to be a "facility" as defined by Act 381. The remaining parcels comprising the Property are either blighted (land bank owned) or adjacent or contiguous to the aforementioned parcels and their development is estimated to increase the captured taxable value of the property and will be combined following acquisition. Further, the 14250 Plymouth and 12400 Strathmoor parcels are also considered a "site" as defined by Part 201 and 213 of Act 451.

The 14250 Plymouth parcel is a "facility" as defined by Act 381, Section 2 and Part 201 of Act 451 due to the presence of benzene, sec-butylbenzene, carbon tetrachloride, chloroform, cis-1,2-dichloroethene, ethylbenene, isopropylbenzene, 2-methylnaphthalene, naphthalene, n-propylbenzene, toluene, trichloroethene, 1,2,4-trimetyhlbenzene, 1,3,5-trimethylbenzene, vinyl chloride, xylens, benzo(a)anthracene, benzo(a)pyrene, benzo(b)fluoranthene, dibenz(a,h)anthracene, fluorathene, phenathrene, arsenic, cadmium, copper, lead, mercury, selenium, silver and zine in the soil and groundwater above the Michigan Department of Environment Great Lakes and Energy ("EGLE") Part 201 Generic Cleanup Criteria (GCC). This parcel is also a "site" as defined by Part 201 and 213 of Act 451 as it is a closed LUST site with 12 releases reported between 1989 and 2002 and another 6 releases reported between 2002 and 2020.

The 12400 Strathmoor parcel is a "facility" due to the presence of arsenic and benzo(a)pyrene in the soil above the EGLE Direct Contact (DC) Criteria.

The 14306 Fullerton parcel is a "facility" due to the presence of arsenic and chromium (total) in the soil above EGLE GCC.

The 12311 Mark Twain parcel is a "facility" due to the presence of arsenic, lead, benzo(a)anthracene, benzo(b)fluoranthene, benzo(a)pyrene, dibenzo(a,h)anthracene and indeno(1,2,3-cd)pyrene in the soil exceed the EGLE DC Criteria. Attachment G includes confirmation of identified contamination.

#### C. Summary of Eligible Activities and Description of Costs (Section 13 (2)(a),(b))

The eligible activities that the Developer intends to conduct at the Property pursuant to this Plan are considered "eligible activities," as defined by Section 2 of Act 381, because they include department specific activities, demolition, lead and asbestos abatement, site preparation, infrastructure improvements, and the development, preparation and implementation of a brownfield plan and/or work plan. A summary of the eligible activities and the estimated cost of each eligible activity intended to be reimbursed with tax increment revenues generated and captured from the Property are shown in the table attached hereto as Attachment E. The eligible activities described in Attachment E are not exhaustive. Subject to the approval of DBRA staff in writing, additional eligible activities may be carried out at the Property, without requiring an amendment to this Plan, so long as such eligible activities are permitted by Act 381 and the cost of such eligible activities does not exceed the total costs stated in Attachment E.

It is currently anticipated that demolition will begin around October 2022, with construction of the Project completed by March of 2024. Unless otherwise agreed to in writing by the DBRA, all eligible activities shall commence within eighteen (18) months after the date the governing body approves this Plan and be completed within three (3) years after execution of the Reimbursement Agreement (as that term is defined below). Any long-term monitoring or operation and maintenance activities or obligations that may be required will be performed in compliance with the terms of this Plan and any documents prepared pursuant to this Plan.

The Developer desires to be reimbursed for the costs of eligible activities as described below. Some eligible activities may commence prior to the adoption of this Plan and, to the extent permitted by Act 381, the costs of such eligible activities shall be reimbursable pursuant to the Reimbursement Agreement. Tax increment revenue generated by the Property will be captured by the DBRA and used to reimburse the cost of the eligible activities completed on the Property pursuant to the terms of a Reimbursement Agreement to be executed by the DBRA and the Developer after approval of this Plan (the "Reimbursement Agreement"), to the extent permitted by Act 381.

In the event this Plan contemplates the capture of tax increment revenue derived from "taxes levied for school operating purposes" (as defined by Section 2(uu) of Act 381 and hereinafter referred to as "School Taxes"), unless otherwise agreed to by the DRBA, the Developer acknowledges and agrees that DBRA's obligation to reimburse the Developer for the cost of eligible activities with tax increment revenue derived from Local Taxes, or Specific Taxes that are considered Local Taxes, (as these capitalized terms are defined by Act 381) is contingent upon: (i) the Developer receiving at least the initial applicable work plan approvals by the Michigan Strategic Fund ("MSF") and EGLE, as may be required pursuant to Act 381, or (ii) the Developer providing the DBRA with evidence, satisfactory to DBRA, that the Developer has the financial means to complete the Project without the capture of, and subsequent reimbursement with, the contemplated School Taxes.

The costs listed in Attachment E are estimated costs and may increase or decrease depending on the nature and extent of any environmental contamination and other unknown conditions encountered on the Property. The actual cost of those eligible activities encompassed by this Plan that will qualify for reimbursement from tax increment revenues generated from the Property and captured by the DBRA shall be governed by the terms of the Reimbursement Agreement. No costs of eligible activities will be qualified for reimbursement except to the extent permitted in accordance with the terms and conditions of the Reimbursement Agreement and Act 381. The Reimbursement Agreement and this Plan will dictate the total cost of eligible activities subject to payment or reimbursement, provided that the total cost of eligible activities subject to payment or reimbursement under the Reimbursement Agreement shall not exceed the estimated costs set forth in Attachment E. As long as the total costs are not exceeded, line item costs of eligible activities may be adjusted after the date this Plan is approved by the governing body, to the extent the adjustments do not violate the terms of the approved EGLE or MSF work plans.

# D. Estimate of Captured Taxable Value and Tax Increment Revenues (Section 13(2)(c)); Beginning Date of Capture of Tax Increment Revenues (Section (13)(2)(f); Impact of Tax Increment Financing on Taxing Jurisdictions (Section 13(2)(g))

This Plan anticipates the capture of tax increment revenues to reimburse the Developer for the costs of eligible activities under this Plan in accordance with the Reimbursement Agreement. Subject to Section 13(b)(16) of Act 381, a table of estimated tax increment revenues to be captured is attached to this Plan as Attachment F. The figures included in Attachment F are estimates and are subject to change depending on actual assessed values and changes to annual millage rates. The Project is also seeking approval of a 12-yr PA 198 industrial facilities property tax abatement which, if approved, will reduce the amount of tax increment revenues available pursuant to this Plan. The PA 198 abatement is included in the tax capture assumptions provided with this Plan in Attachment F.

Tax increments are projected to be captured and applied to the (i) reimbursement of eligible activity costs and payment of DBRA administrative and operating expenses, (ii) make deposits into the State Brownfield Redevelopment Fund (SBRF), and (iii) to make deposits into the DBRA's Local Brownfield Revolving Fund (LBRF), if available, as follows:

	Reimbursement	<b>DBRA</b>			<b>Impact on</b>
<b>Taxing</b>	Costs	<b>Admin Costs</b>	<b>SBRF</b>	<b>LBRF</b>	<b>Taxing</b>
<b>Jurisdictions</b>			<b>Capture</b>	<b>Capture</b>	<b>Jurisdiction</b>
School	\$6,975,753	\$0	\$0	\$0	\$6,975,753
Operating Tax					
State Education	\$1,803,648	\$0	\$1,232,594	\$0	\$3,036,242
Tax					
City General	\$6,291,880	\$1,964,203	\$0	\$0	\$8,256,083
Op					
Wayne County	\$1,776,907	\$554,716	\$0	\$0	\$2,331,623
Op					
HCMA	\$65,877	\$20,565	\$0	\$0	\$86,442
Wayne County	\$295,105	\$92,126	\$0	\$0	\$387,231
Jail					
Library	\$1,460,295	\$455,876	\$0	\$0	\$1,916,171
Wayne County	\$77,356	\$24,149	\$0	\$0	\$101,504
Parks					
WCCC	\$1,021,043	\$318,750	\$0	\$0	\$1,339,793
Wayne County	\$311,346	\$97,196	\$0	\$0	\$408,542
Wayne County	\$1,719,293	\$536,730	\$0	\$0	\$2,256,023
ISD					
$TOTAL^1$	\$21,798,503	\$4,064,311	\$1,232,594	\$0	\$27,095,408

The following taxes are projected to be generated <u>but shall not to be captured</u> during the life of the Plan:

City Debt	\$3,724,175
School Debt	\$5,379,364
DIA	\$82,553
Zoo	\$41,256
TOTAL	\$9,227,348

This Plan includes total Developer eligible activities of \$32,697,754, however, current tax increment revenue projections anticipate that only \$21,798,503 will be available to reimburse the Developer for its eligible activities costs during the term of this Plan. The Developer intends to submit reimbursement requests for the maximum amount of eligible costs approved for eligible activities under this Plan.

In no event shall the duration of this Plan exceed thirty-five (35) years following the date of the governing body's resolution approving this Plan, nor shall the duration of the tax capture exceed the lesser of the period authorized under subsection (5) of Section 13 of Act 381 or 30 years. Further, in no event shall the beginning date of the capture of tax increment revenues be later than five (5) years after the date of the governing body's resolution approving this Plan or such other date authorized by Act 381. The first year of

\_

<sup>&</sup>lt;sup>1</sup> This is projected TIF Capture, but the total requested TIF Reimbursement is \$32,697,754.

capture is anticipated to be the 2025 tax year (commencing with the summer 2025 property taxes.

### E. Plan of Financing (Section 13(2)(d)); Maximum Amount of Indebtedness (Section 13(2)(e))

The eligible activities are to be financed solely by the Developer. The DBRA will reimburse the Developer for the cost of approved eligible activities, but only from tax increment revenues generated and captured from the Property. No advances have been or shall be made by the City or the DBRA for the costs of eligible activities under this Plan.

All reimbursements authorized under this Plan shall be governed by the Reimbursement Agreement. The inclusion of eligible activities and estimates of costs to be reimbursed in this Plan are intended to authorize the DBRA to fund such reimbursements and does not obligate the DBRA or the City to fund any reimbursement or to enter into the Reimbursement Agreement providing for the reimbursement of any costs for which tax increment revenues may be captured under this Plan, or which are permitted to be reimbursed under this Plan. The amount and source of any tax increment revenues that will be used for purposes authorized by this Plan, and the terms and conditions for such use and upon any reimbursement of the expenses permitted by this Plan, will be provided solely under the Reimbursement Agreement contemplated by this Plan.

If agreed upon by the Developer and the DBRA, and so long as the applicable agency/department of the State of Michigan approves an Act 381 Work Plan including this Plan, the DBRA may incur note or bonded indebtedness to finance the purposes of this Plan; provided that any such note or bonded indebtedness contemplated by this section shall be (i) subject to approval by the DBRA Board of Directors and other approvals required in accordance and compliance with Act 381 and applicable law; (ii) non-recourse to the DBRA; and (iii) in an amount not to exceed the maximum amount of tax increment revenues authorized for capture under this Plan and any subsequent Act 381 work plan approvals.

Reimbursements under the Reimbursement Agreement shall not exceed the cost of eligible activities permitted under this Plan.

#### F. Duration of Plan (Section 13(2)(f))

Subject to Section 13b(16) of Act 381, the beginning date and duration of capture of tax increment revenues from the Property shall occur in accordance with the tax increment financing ("TIF") table included as Attachment F. In no event, however, shall this Plan extend beyond the maximum term allowed by Section 13(b)(16) of Act 381 for the duration of this Plan. The first year of capture is anticipated to be 2025. Furthermore, this Plan, or any subsequent amendment thereto, may be abolished or terminated in accordance with Section 14(8) of Act 381 in the event of any of the following:

- a. The governing body may abolish this Plan (or any subsequent amendment thereto) when it finds that the purposes for which this Plan was established have been accomplished.
- b. The governing body may terminate this Plan (or any subsequent amendment thereto) if the project for which eligible activities were identified in this Plan (or any subsequent amendment thereto) fails to occur with respect to the eligible property for at least two (2) years following the date of the governing body's resolution approving this Plan (or any subsequent amendment thereto), provided that the governing body first does both of the following: (i) gives 30 days' written notice to the Developer at its last known address by certified mail or other method that documents proof of delivery attempted; and (ii) provides the Developer with an opportunity to be heard at a public meeting.

Notwithstanding anything in this subsection to the contrary, this Plan (or any subsequent amendment thereto) shall not be abolished or terminated until the principal and interest on bonds, if any, issued under Section 17 of Act 381 and all other obligations to which the tax increment revenues are pledged have been paid or funds sufficient to make the payment have been identified or segregated.

#### G. Effective Date of Inclusion in Brownfield Plan

The Property will become a part of this Plan on the date this Plan is approved by the governing body.

#### H. Displacement/Relocation of Individuals on Eligible Property (Section 13(2)(i-l))

There will be no displacement or relocation of persons or businesses under this Plan.

#### I. Local Brownfield Revolving Fund ("LBRF") (Section 8); (Section 13(2)(m))

The DBRA has established a Local Brownfield Revolving Fund ("LBRF"). The LBRF will consist of all tax increment revenues authorized to be captured and deposited in the LBRF, as specified in Section 13(5) of Act 381, under this Plan and any other plan of the DBRA. It may also include funds appropriated or otherwise made available from public or private sources.

The amount of tax increment revenue authorized for capture and deposit in the LBRF is estimated at \$0. All funds, if any, deposited into the LBRF shall be used in accordance with Section 8 of Act 381.

#### J. Brownfield Redevelopment Fund (Section 8a); (Section 13(2)(m))

The DBRA shall pay to the Department of Treasury at least once annually an amount equal to 50% of the taxes levied under the state education tax, 1993 PA 331, MCL 211.901 to 211.906, that are captured under this Plan for up to the first twenty-five (25) years of the duration of capture of tax increment revenues for each eligible property included in this Plan. If the DBRA pays an amount equal to 50% of the taxes levied under the state education tax, 1993 PA 331, MCL 211.901 to 211.906, on a parcel of eligible property to the Department of Treasury under Section 13b(14) of Act 381, the percentage of local taxes levied on that parcel and used to reimburse eligible activities for the Project under this Plan

shall not exceed the percentage of local taxes levied on that parcel that would have been used to reimburse eligible activities for the Project under this Plan if the 50% of the taxes levied under the state education tax, 1993 PA 331, MCL 211.901 to 211.906, on that parcel were not paid to the Department of Treasury under Section 13b(14) of Act 381.

#### K. Developer's Obligations, Representations and Warrants; (Section 13(2)(m))

The Developer and its affiliates shall comply with all applicable laws, ordinances, executive orders, or other regulations imposed by the City or any other properly constituted governmental authority with respect to the Property and shall use the Property in accordance with this Plan.

The Developer, at its sole cost and expense, shall be solely responsible for and shall fully comply with all applicable federal, state, and local relocation requirements in implementing this Plan.

The Developer represents and warrants that a Phase I Environmental Site Assessment ("ESA") has been prepared and conducted on the Property, and if appropriate, a Phase II ESA, baseline environmental assessment, and due care plan, pursuant to Part 201 of Michigan's Natural Resources and Environmental Protection Act (MCL 324.20101 *et seq.*), will be prepared and conducted on the Property (collectively, the "Environmental Documents"). Attached hereto as Attachment G is the City of Detroit's Department of Buildings, Safety Engineering and Environmental acknowledgement of its receipt of the Environmental Documents.

The Developer further represents and warrants that the Project does not and will not include a City of Detroit Land Bank Authority, Wayne County Land Bank Authority or State of Michigan Land Bank financing component.

Except as otherwise agreed to by the DBRA, any breach of a representation or warranty contained in this Plan shall render the Plan invalid, subject to the Developer's reasonable opportunity to cure as described in the Reimbursement Agreement.

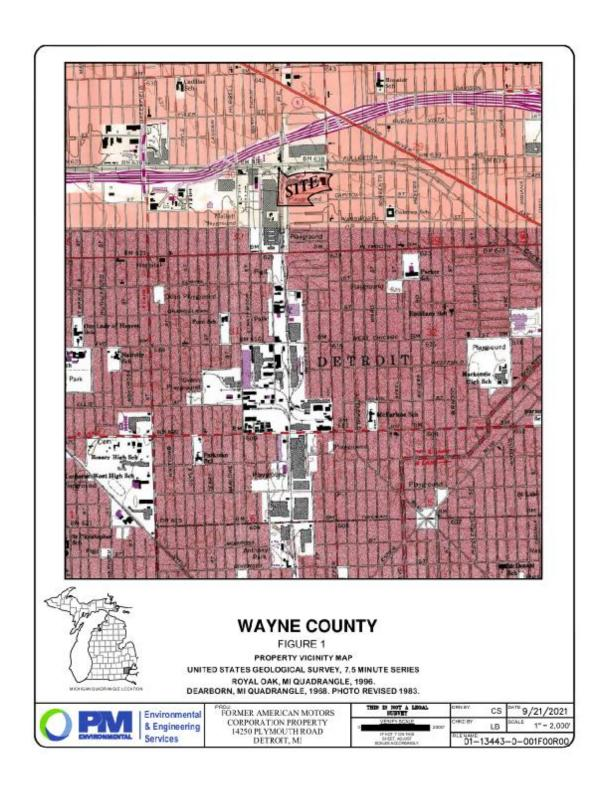
23362490-10

#### III. ATTACHMENTS

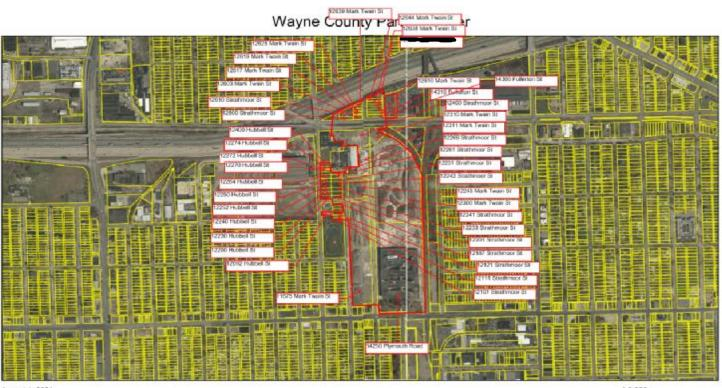
#### **General Property Boundary**

#### ATTACHMENT A

#### Site Map



#### **General Property Boundary**



August 4, 2021

1:9,028 0 0.07 0.15 0.3mi 0 0.13 0.25 0.5sm

SEMCOG. Ewi Cornels. Sen. HERE. Gennin, INCREMENT P. Informag, USSS METINASA, EPA, USDA



**ROW** Areas to be vacated

#### **ELIGIBLE PROPERTY MAP**

Adjacent & Contiguous

339 Mark Twain St



August 4, 2021



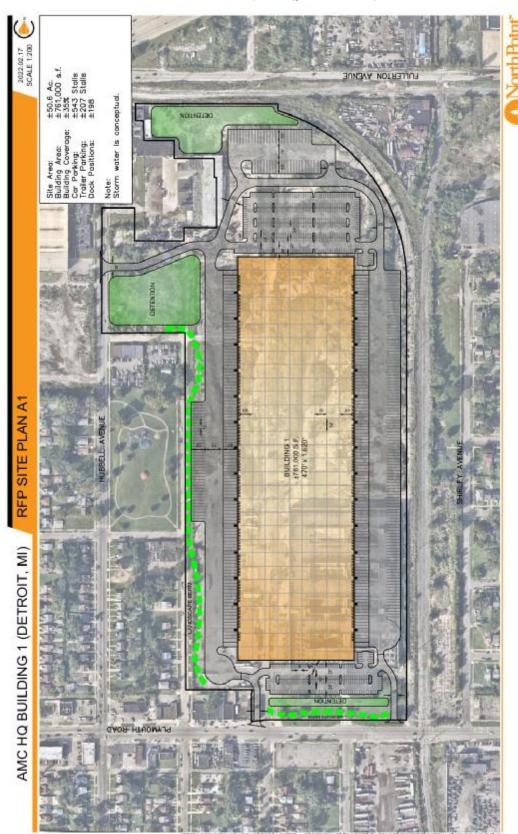
SEMICOG, EKI CANADA, EKY, HERE, GARMIN, INCREMENT P., Intermap, USGS, METRINASA, EPA, USDA.

#### PREFERRED SITE PLAN



O North Point

#### ALTERNATE SITE PLAN



#### ATTACHMENT B

#### Legal Descriptions of Eligible Property to which the Plan Applies

**Address:** 14250 Plymouth Road

Detroit, Michigan 48227

**Parcel ID:** 22006074.001

**Legal Description:** Part of the Southeast ¼ of Section 30, Town 1 South, Range 11 East, described as follows: Beginning at a point in the East line of Mark Twain (60 feet wide) 60 feet Northerly along said line from South line of said Section; Thence North 00 degrees 07 minutes 55 seconds West, 1200 feet; Thence North 89 degrees 58 minutes 05 seconds East, 566.54 feet; Thence South 00 degrees 03 minutes 55 seconds East, 1200 feet; Thence Westerly along the North line of Plymouth Rd., 565.14 feet to the Point of Beginning

**Address:** 14306 Fullerton Avenue

Detroit, Michigan 48227

**Parcel ID:** 22006735.

**Legal Description:** Beginning at a point in the center line of Fullerton Avenue, said point being North 89 degrees 45 minutes East, 193.00 feet and due South 33.0 feet from an Iron pipe located at the Northeast corner of Fullerton and Mark Twain Avenues, said point of beginning being also the Southeast corner of Schoolcraft Subdivision No. 2 of part of the West half of Northeast quarter of Section 30, Town 1 South, Range 11 East, Greenfield Township, Liber 30 on Page 90 of Plats, Wayne County Records, running thence due North along the Easterly line of said Subdivision, 324.76 feet to a point; Thence North 70 degrees 48 minutes East along the Southerly line of said Subdivision 37.06 feet to a point; Thence North 69 degrees 23 minutes 30 seconds East, 50.29 feet to a point; Thence due South 370.23 feet to a point in the center line of Fullerton Avenue; Thence South 89 degrees 45 minutes West along said center line of Fullerton Avenue 157.07 feet to the point of beginning, being a part of the Northeast 1/4 of Section 30, Town 1 South, Range 11 East.

**Address:** 14310 Fullerton Avenue

Detroit, Michigan 48227

**Parcel ID:** 22036580.

**Legal Description:** Lot 72, Schoolcraft Subdivision No. 2, according to the recorded plat thereof, as recorded in Liber 30 of Plats, Page 90, Wayne County Records

**Address:** 12092 Hubbell Avenue

Detroit, Michigan 48227

**Parcel ID:** 22038858.

**Legal Description:** The North 57.33 feet of the South 123.33 feet of Lot 4, Frischkorn's Grand River Farms, according to the recorded plat thereof, as recorded in Liber 39 of Plats, Page 64, Wayne County Records.

**Address:** 12200 Hubbell Avenue

Detroit, Michigan 48227

**Parcel ID:** 22038860.

**Legal Description:** The South 53.5 feet of Lot 3, Frischkorn's Grand River Farms, according to the recorded plat thereof, as recorded in Liber 39 of Plats, Page 64, Wayne County Records.

**Address:** 12230 Hubbell Avenue

Detroit, Michigan 48227

**Parcel ID:** 22038861.

**Legal Description:** The North 53.5 feet of the South 107 feet of Lot 3, Frischkorn's Grand River Farms, according to the recorded plat thereof, as recorded in Liber 39 of Plats, Page 64, Wayne County Records.

**Address:** 12240 Hubbell Avenue

Detroit, Michigan 48227

**Parcel ID:** 22038862.001

**Legal Description:** The South 48 feet of the North 132 feet of Lot 3, Frischkorn's Grand River Farms, according to the recorded plat thereof, as recorded in Liber 39 of Plats, Page 64, Wayne County Records.

**Address:** 12250 Hubbell Avenue

Detroit, Michigan 48227

**Parcel ID:** 2203863.001

**Legal Description:** The South 46 feet of Lot 2, Frischkorn's Grand River Farms, according to the recorded plat thereof, as recorded in Liber 39 of Plats, Page 64, Wayne County Records.

**Address:** 12252 Hubbell Avenue

Detroit, Michigan 48227

**Parcel ID:** 22038862.002L

**Legal Description:** The North 84 feet of Lot 3, Frischkorn's Grand River Farms, according to the recorded plat thereof, as recorded in Liber 39 of Plats, Page 64, Wayne County Records.

**Address:** 12264 Hubbell Avenue

Detroit, Michigan 48227

**Parcel ID:** 22038863.002L

**Legal Description:** The North 46 feet of South 92 feet of Lot 2, Frischkorn's Grand River Farms, according to the recorded plat thereof, as recorded in Liber 39 of Plats, Page 64, Wayne County Records.

**Address:** 12270 Hubbell Avenue

Detroit, Michigan 48227

**Parcel ID:** 22038864.

**Legal Description:** The North 40 feet of South 132 feet of Lot 2, Frischkorn's Grand River Farms, according to the recorded plat thereof, as recorded in Liber 39 of Plats, Page 64, Wayne County Records.

**Address:** 12272 Hubbell Avenue

Detroit, Michigan 48227

**Parcel ID:** 22038865.001

**Legal Description:** The North 33 feet of South 165 feet of Lot 2, Frischkorn's Grand River Farms, according to the recorded plat thereof, as recorded in Liber 39, Page 64, Wayne County Records

**Address:** 12274 Hubbell Avenue

Detroit, Michigan 48227

**Parcel ID:** 22038865.002L

**Legal Description:** The North 33 feet of South 198 feet of Lot 2, Frischkorn's Grand River Farms, according to the recorded plat thereof, as recorded in Liber 39 of Plats, Page 64, Wayne County Records.

**Address:** 12400 Hubbell Avenue

Detroit, Michigan 48227

**Parcel ID:** 22038866-9

**Legal Description:** The North 66 feet of Lot 2, Frischkorn's Grand River Farms, according to the recorded plat thereof, as recorded in Liber 39 of Plats, Page 64, Wayne County Records.

**Address:** 11675 Mark Twain Street

Detroit, Michigan 48227

**Parcel ID:** 22037444-59

**Legal Description:** Lots 22 through 24, and Lots 31 through 33, and vacant Wadsworth Avenue and adjacent said lots, Frischkorn's Grand River Farms, according to the recorded plat thereof, as recorded in Liber 39 of Plats, Page 64, Wayne County Records. ALSO, Lots 44 through 58, and Lots 72 through 86, and vacated alleys adjacent to said lots, New Plymouth Road Subdivision, according to the recorded plat thereof, as recorded in Liber 46, Page 93 of Plats, Wayne County Records.

**Address:** 12245 Mark Twain Street

Detroit, Michigan 48227

**Parcel ID:** 22037438-43

**Legal Description:** Lot 34 and Lot 21, Frischkorn's Grand River Farms, according to the recorded plat thereof, as recorded in Liber 39 of Plats, Page 64, Wayne County Records.

**Address:** 12300 Mark Twain Street

Detroit, Michigan 48227

**Parcel ID:** 2206074.002

**Legal Description:** Part of the Southeast quarter of Section 30, Town 1 South, Range 11 East; described as beginning at a point in East Line of Mark Twain Avenue (60 feet wide) distant North 00 degrees 07 minutes 55 seconds West 1200 feet from Intersection of North line of Plymouth Road (103 feet wide); Thence North 00 degrees 07 minutes 55 seconds West 649.19 feet; Thence South 89 degrees 54 minutes 45 seconds West 27 feet; Thence North 00 degrees 05 minutes 15 seconds West 406.56 feet; Thence North 89 degrees 54 minutes 45 seconds East 70.52 feet; Thence on a curve to the right 193.61 feet, with a radius of 590 feet whose chord bears North 41 degrees 57 minutes 51 second East 194.74 feet; Thence on a curve to the right 792.56 feet, with a radius is 716.79 feet; whose chord bears South 31 degrees 44 minutes 29 seconds East 752.80 feet; Thence South 00 degrees

03 minutes 55 seconds East 558.58 feet; Thence South 89 degrees 58 minutes 05 seconds West 566.54 feet to the point of beginning.

**Address:** 12310 Mark Twain Street

Detroit, Michigan 48227

**Parcel ID:** 2200674.003

**Legal Description:** That part of the Southeast <sup>1</sup>/<sub>4</sub> of Section 30, Town 1 South, Range 11 East, described as beginning at a point at the intersection of the Easterly platted right-ofway line of Mark Twain Avenue (33 feet wide) and the projections of the Northerly line of vacated Foley Avenue (60 feet wide) said point being distant North 00 degrees 05 minutes 15 seconds West 406.56 feet and North 89 degrees 45 minutes 18 seconds East 33.00 feet from the intersection of the West line of Mark Twain Avenue (60 feet wide) and the North line of Foley Avenue (60 feet wide) as opened; Thence North 00 degrees 05 minutes 15 seconds West 220.09 feet to the Southerly line of the Chesapeake and Ohio Railroad rightof-way; Thence North 89 degrees 45 minutes 18 seconds East 27.00 feet to a point at the Easterly right-of-way line of Vacated Mark Twain Avenue (recorded as vacated Foley Avenue) (60 feet wide) on the said Railroad right-of-way; Thence North 89 degrees 42 minutes 15 seconds East, 49.01 feet along the South line of the Chesapeake and Ohio Railroad right-of-way, also being the North line of the Bormans Property; Thence South 00 degrees 17 minutes 45 seconds East 28.81 feet; Thence 132.84 feet along an arc of a non-tangent curve to the right, also being the South right-of-way line of the Chesapeake and Ohio Railroad, whose central angle is 10 degrees 37 minutes 08 seconds and a radius of 716.79 feet and whose chord bears South 68 degrees 40 minutes 53 seconds East 132.55 feet; Thence 193.61 feet along an arc of a non tangent curve to the left whose central angle is 18 degrees 48 minutes 05 seconds, radius of 590.00 feet, and whose chord bears South 41 degrees 57 minutes 51 seconds West 192.74 feet; Thence South 89 degrees 54 minutes 45 seconds West 70.52 feet to the point of beginning.

**Address:** 12311 Mark Twain Street

Detroit, Michigan 48227

**Parcel ID:** 22038870-3

**Legal Description:** Lot 36 and parts of Lots 19, 20, and 35, and South quarter of vacated Foley Avenue (60 feet wide), adjacent to said Lot 36 and that part of Lot 19, Frischkorn's Grand River Farms, according to the recorded plat thereof, as recorded in Liber 39 of Plats, Page 64, Wayne County Records, described as: Beginning at the intersection of the West line of Mark Twain Avenue (60 feet wide), and the North line of Foley Avenue (60 feet wide), as opened; Thence along said North line, South 89 degrees 54 minutes 45 seconds West, 264.52 feet to the East line of Strathmore Avenue (66 feet wide); Thence along said East line, North 0 degrees 07 minutes 09 seconds West, 125.10 feet; Thence North 89 degrees 45 minutes 06 seconds East, 132.00 feet; Thence North 0 degrees 25 minutes 40 seconds West, 18.06 feet to the wall of an existing building; Thence along said wall, South 89 degrees 54 minutes 45 seconds West, 1.04 feet to the

wall of another existing building; Thence along said building wall, North 0 degrees 24 minutes 0 seconds West 185.30 feet to a jog in said wall; Thence along said jog in wall, North 89 degrees 26 minutes 31 seconds West, 9.38 feet to a jog in said wall; Thence along said jog in wall, North 0 degrees 29 minutes 39 seconds West, 47.63 feet to the centerline of vacated Foley Avenue; Thence along said centerline, North 89 degrees 54 minutes 45 seconds East, 144.47 feet to the West line of Mark Twain; Thence along said West line, South 0 degrees 05 minutes 15 seconds East, 376.56 feet to the point of beginning.

Address: 12603 Mark Twain Street

Detroit, Michigan 48227

**Parcel ID:** 22037437.

**Legal Description:** Lot 71, and the South 17.5 feet of Lot 70, Schoolcraft Subdivision No. 2, according to the recorded plat thereof, as recorded in Liber 30 of Plats, Page 90, Wayne County Records.

**Address:** 12610 Mark Twain Street

Detroit, Michigan 48227

**Parcel ID:** 22036581.

**Legal Description:** Lot 73, Schoolcraft Subdivision No. 2, according to the recorded plat thereof, as recorded in Liber 30 of Plats, Page 90, Wayne County Records.

**Address:** 12617 Mark Twain Street

Detroit, Michigan 48227

**Parcel ID:** 22037436.

**Legal Description:** The North 17.5 feet of Lot 70, Schoolcraft Subdivision No. 2, according to the recorded plat thereof; as recorded in Liber 30 of Plats, Page 90, Wayne County Records.

**Address:** 12619 Mark Twain Street

Detroit, Michigan 48227

**Parcel ID:** 22037435.

**Legal Description:** Lot 69, Schoolcraft Subdivision No. 2, according to the recorded plat thereof, as recorded in Liber 30 of Plats, Page 90, Wayne County Records.

**Address:** 12625 Mark Twain Street

Detroit, Michigan 48227

**Parcel ID:** 22037434.

**Legal Description:** Lot 68, Schoolcraft Subdivision No. 2, according to the recorded plat thereof, as recorded in Liber 30 of Plats, Page 90, Wayne County Records.

Address: 12638 Mark Twain Street

Detroit, Michigan 48227

**Parcel ID:** 22036585.

**Legal Description:** Lot 77, Schoolcraft Subdivision No. 2, according to the recorded plat thereof, as recorded in Liber 30 of Plats, Page 90, Wayne County Records.

**Address:** 12639 Mark Twain Street

Detroit, Michigan 48227

**Parcel ID:** 22037433.001

**Legal Description:** All that part of Lots 65, 66, and 67, Schoolcraft Subdivision Number 2 of part of the West One-Half (W ½) of the Northeast One-Quarter (NE ¼) of Section 30, Town 1 South, Range 11 East, City of Detroit, Wayne County, Michigan, as recorded in Liber 30, page 90 of Plats, Wayne County Records, which lies Southeasterly of a line described as: Commencing at the Southeast corner of said Lot 65; Thence North 01 degrees 39 minutes 32 seconds West along the East lot line 20.33 feet to the point of beginning; Thence South 63 degrees 16 minutes 35 seconds West to the West lot line of said Lot 66, which is 3.56 feet North of the Southwest corner of said Lot 66 and the point of ending. Also described on Tax Rolls As:

The South 53.33 feet on the East line, being 3.56 feet on the West line of Lots 65 and 66, Also a triangular part of Lot 67, being West 35.81 feet on the North line, and North 16.75 feet on the West line, Schoolcraft Subdivision No. 2, Liber 30, Page 90 of Plats.

**Address:** 12644 Mark Twain Street

Detroit, Michigan 48227

**Parcel ID:** 22036586-97

**Legal Description:** Lot 78, Schoolcraft Subdivision No. 2, according to the recorded plat thereof, as recorded in Liber 30 of Plats, Page 90, Wayne County Records.

**Address:** 12101 Strathmoor Street

Detroit, Michigan 48227

**Parcel ID:** 22038551-2

**Legal Description:** The South 37 feet of Lot 15, Frischkorn's Grand River Farms, according to the recorded plat thereof, as recorded in Liber 39 of Plats, Page 64, Wayne County Records.

**Address:** 12111 Strathmoor Street

Detroit, Michigan 48227

**Parcel ID:** 22038550.

**Legal Description:** The North 37 feet of the South 74 feet of Lot 15, Frischkorn's Grand River Farms, according to the recorded plat thereof, as recorded in Liber 39 of Plats, Page 64, Wayne County Records.

Address: 12121 Strathmoor Street

Detroit, Michigan 48227

**Parcel ID:** 22038549.

**Legal Description:** The North 45.5 feet of the South 119.5 feet of Lot 15, Frischkorn's Grand River Farms, according to the recorded plat thereof, as recorded in Liber 39 of Plats, Page 64, Wayne County Records.

**Address:** 12187 Strathmoor Street

Detroit, Michigan 48227

**Parcel ID:** 22038546.

**Legal Description:** The North 40 feet of Lot 15, Frischkorn's Grand River Farms, according to the recorded plat thereof, as recorded in Liber 39 of Plats, Page 64, Wayne County Records.

**Address:** 12201 Strathmoor Street

Detroit, Michigan 48227

**Parcel ID:** 22038545.

**Legal Description:** The South 53.5 feet of Lot 16, Frischkorn's Grand River Farms, according to the recorded plat thereof, as recorded in Liber 39 of Plats, Page 64, Wayne County Records.

**Address:** 12233 Strathmoor Street

Detroit, Michigan 48227

**Parcel ID:** 22038544.

**Legal Description:** The North 53.50 feet of the South 107 feet of Lot 16, Frischkorn's Grand River Farms, according to the recorded plat thereof, as recorded in Liber 39 of Plats, Page 64, Wayne County Records.

**Address:** 12241 Strathmoor Street

Detroit, Michigan 48227

**Parcel ID:** 22038543.002L

**Legal Description:** The South 52 feet of the North 132 feet of Lot 16, Frischkorn's Grand River Farms, according to the recorded plat thereof, as recorded in Liber 39 of Plats, Page 64, Wayne Count Records.

**Address:** 12243 Strathmoor Street

Detroit, Michigan 48227

Parcel ID: 22038543.001

**Legal Description:** The North 80 feet of Lot 16, Frischkorn's Grand River Farms, according to the recorded plat thereof, as recorded in Liber 39 of Plats, Page 64, Wayne County Records.

Address: 12251 Strathmoor Street

Detroit, Michigan 48227

**Parcel ID:** 22038542.003L

**Legal Description:** The South 44 feet of Lot 17, Frischkorn's Grand River Farms, according to the recorded plat thereof, as recorded in Liber 39 of Plats, Page 64, Wayne County Records.

**Address:** 12261 Strathmoor Street

Detroit, Michigan 48227

**Parcel ID:** 22038542.002

**Legal Description:** The North 44 feet of the South 88 feet of Lot 17, Frischkorn's Grand River Farms, according to the recorded plat thereof, as recorded in Liber 39 of Plats, Page 64, Wayne County Records.

**Address:** 12269 Strathmoor Street

Detroit, Michigan 48227

**Parcel ID:** 22038542.001

**Legal Description:** The North 44 feet of South 132 feet of Lot 17, Frischkorn's Grand River Farms, according to the recorded plat thereof, as recorded in Liber 39 of Plats, Page 64, Wayne County Records.

**Address:** 12400 Strathmoor Street

Detroit, Michigan 48227

**Parcel ID:** 22038877.

**Legal Description:** Lots 37 and 38 and part of Lot 39 and vacated Foley Avenue, Strathmoor Avenue and Mark Twain Avenue Frischkorn's Grand River Farms, according to the recorded plat thereof, as recorded in Liber 39 of Plats, Page 64, Wayne County Records, described as: beginning at a point on the Westerly right-of-way line of Mark Twain Avenue (60 feet wide) and the center line of vacated Foley Avenue (60 feet wide), said point being distant North 00 degrees 05 minutes 15 seconds West, 376.56 feet from the intersection of the Westerly line of Mark Twain Avenue (60 feet wide) and the Northerly line of Foley Avenue, opened (60 feet wide); thence South 89 degrees 54 minutes 45 seconds West, 144.47 feet; thence North 00 degrees 29 minutes 39 seconds West, 29.19 feet; thence South 89 degrees 54 minutes 45 seconds West, 161.13 feet; thence North 00 degrees 32 minutes 09 seconds West, 64.21 feet; thence South 89 degrees 55 minutes 00 seconds West, 123.00 feet; thence North 00 degrees 15 minutes 00 seconds East, 40.91 feet; thence South 89 degrees 55 minutes 00 seconds West, 0.70 feet; thence North 00 degrees 15 minutes 00 seconds East, 40.23 feet; thence North 89 degrees 04 minutes 46 seconds West, 31.71 feet; thence North 00 degrees 11 minutes 51 seconds East, 39.20 feet; thence North 89 degrees 18 minutes 43 seconds West, 1.82 feet; thence North 00 degrees 07 minutes 09 seconds West, 34.40 feet to the South line of the Chesapeake and Ohio Railroad; thence along said South line, North 89 degrees 45 minutes 18 seconds East, 495.87 feet to the 33 foot line of Mark Twain Avenue (vacated); thence along said line of vacated Mark Twain Avenue, South 00 degrees 05 minutes 15 seconds East, 220.09 feet; thence South 89 degrees 54 minutes 45 seconds West, 33.00 feet; thence South 00 degrees 05 minutes 15 seconds East, 30.00 feet to the point of beginning.

**Address:** 12600 Strathmoor Street

Detroit, Michigan 48227

**Parcel ID:** 22037698.

**Legal Description:** Lot 64, Strathmoor Subdivision, according to the recorded plat thereof, as recorded in Liber 32 of Plats, Page 22, Wayne County Records.

**Address:** 12610 Strathmoor Street

Detroit, Michigan 48227

**Parcel ID:** 22037699-710

**Legal Description:** Lot 63, and the South 28.45 feet on West line, being the South 106.72 feet on the East line of Lots 60 through 62, Strathmoor Subdivision, according to the recorded plat thereof, as recorded in Liber 32 of Plats, Page 22, Wayne County Records.

Including the right of ways highlighted in Attachment A within the Eligible Property that will be abandoned as part of the Project, as well as all right of ways (active or abandoned) adjacent to the Eligible Property that shall be included in the Plan.

#### ATTACHMENT C

#### **Project Description**

**Project Name:** Former AMC Headquarters Redevelopment

#### **Project Location:**

14250 Plymouth Road	12300 Mark Twain Street	12233 Strathmoor Street
14306 Fullerton Avenue	12310 Mark Twain Street	12241 Strathmoor Street
14310 Fullerton Avenue	12311 Mark Twain Street	12243 Strathmoor Street
12092 Hubbell Avenue	12603 Mark Twain Street	12251 Strathmoor Street
12200 Hubbell Avenue	12610 Mark Twain Street	12261 Strathmoor Street
12230 Hubbell Avenue	12617 Mark Twain Street	12269 Strathmoor Street
12240 Hubbell Avenue	12619 Mark Twain Street	12400 Strathmoor Street
12250 Hubbell Avenue	12625 Mark Twain Street	12600 Strathmoor Street
12252 Hubbell Avenue	12638 Mark Twain Street	12610 Strathmoor Street
12264 Hubbell Avenue	12639 Mark Twain Street	
12270 Hubbell Avenue	12644 Mark Twain Street	
12272 Hubbell Avenue	12101 Strathmoor Street	
12274 Hubbell Avenue	12111 Strathmoor Street	
12400 Hubbell Avenue	12121 Strathmoor Street	
11675 Mark Twain Street	12187 Strathmoor Street	
12245 Mark Twain Street	12201 Strathmoor Street	

Properties are all under contract

City of Detroit, Wayne County, Michigan

**Type of Eligible Property:** Facility, blighted, and adjacent and contiguous – parcels to

be combined.

**Total Project Investment:** Approximately \$72.1 million

Eligible Activities: Baseline environmental assessment activities, department

specific activities, demolition, lead and asbestos abatement, site preparation, infrastructure improvements, and development, preparation and implementation of brownfield

plan and work plan.

**Reimbursable Costs:** \$32,697,754 – Developer will seek reimbursement for the

maximum amount of eligible costs approved for eligible activities under this Plan. While there are \$32,697,754 in eligible activities, current projections estimate approximately \$21,798,503 of tax increment revenue will be generated from the Property and available for capture and

reimbursement under this Plan.

Years to Complete Payback: 30 years of capture

**Base TV/New TV Estimate:** Base \$14,256/ New \$14,560,000

**Project Overview:** 

Northpoint Development is proposing a development of the Property located in the City of Detroit, Wayne County. The development will include demolition and abatement and preparation of the site for the construction of one to two buildings, comprising approximately 728,000 to 761,000 total square feet of industrial space to be utilized by one or more tenants. The Project will also seek approval of a 12yr PA 198 abatement.

The Property was historically occupied by several commercial entities, including the Kelvinator Corporation which merged with Nash Motors to become Nash-Kelvinator. The company later came to be known American Motors Corporation. Other entities that have occupied portions of the Property are Watson-Rose Manufacturing Company, Ray Jacobs Machinery and J. Lewis Company.

The site is currently not in use and owned by various entities, including the City of Detroit – P&DD, City of Detroit Land Bank Authority and the others listed above and will be acquired by Northpoint Development prior to undertaking the eligible activities contemplated by this Plan on the Property. The site consists of approximately 50 acres over forty-one (41) parcels. The Project includes substantial demolition and abatement in order to prepare the site for construction.

The various parcels are all under contract by the Developer and the plan is to incorporate them into the overall development. Any buildings or debris located on these parcels will be demolished or removed as part of the redevelopment.

The Project is expected to generate approximately \$72.1 million in investment with approximately 350+ new jobs. The Project will significantly improve the site with the presence of a new industrial site that will remove blight, improve infrastructure, increase property taxes, and create new permanent and temporary jobs associated with the redevelopment activities.

#### ATTACHMENT D

#### **Support Letters**

Coleman A. Young Municipal Center 2 Woodward Avenue, Suite 808 Detroit, Michigan 48226 Phone 313•224•1339 www.detroitmi.gov

April 4, 2022

Ms. Jennifer Kanalos Authorized Agent Detroit Brownfield Redevelopment Authority 500 Griswold, Suite 2200 Detroit, Michigan 48226

**RE: Former AMC Headquarters Redevelopment Plan** 

Dear Ms. Kanalos,

The Detroit Brownfield Redevelopment Authority (DBRA) has asked that the Planning and Development Department review and comment on the former AMC Headquarters Redevelopment Plan (the "Plan).

NorthPoint Development, LLC is the project developer ("Developer"). The property is located on the north side of Plymouth Road and east of Strathmoor St., encompassing roughly 34 totaling approximately 56 acres. The Plan includes demolition of the vacant AMC building, infrastructure improvements, and environmental remediation.

The Plan involves the redevelopment of the former AMC Headquarters into at least 500,000 square feet of speculative Class A industrial, suited for advanced manufacturing, assembly, distribution, and logistics. This project is similar in size, scope, and building design to the redevelopment of the former Cadillac Stamping Plant site that is currently being redeveloped by the Developer. The project will have multiple access points to provide efficient circulation around the property, while directing trucks north to Fullerton via Hubbell to limit truck traffic near homes. The property will be screened along Strathmoor St., with offsite improvements to Mallet Playground and Shirley greenway providing additional buffering and landscaping to the east and west of the site. Total investment is estimated at \$66 million.

The review for this redevelopment plan is ongoing. Comments on the latest plan have been forwarded to the developer. The Planning and Development Department recommends conditional approval of the brownfield plan, provided the developer sufficiently addressing our outstanding comments.

-ann

Russell Baltimore

Assistant Director, Design Review

# Planning and Development Department

B. Vosburg C. Capier CC:

Coleman A, Young Municipal Center 2 Woodward Avenue, Suite 808 Detroit, Michigan 48225 Phone 313+224+1339 www.detroitmi.gov

March 29, 2022

Tim Conder, Vice President NorthPoint Development 3825 NW 41<sup>st</sup> Street, Suite 500 Riverside, MO 64150

RE: Tier 2 Community Benefits Ordinance Requirements for NorthPoint Development, LLC Project at the former AMC Headquarters

Dear Mr. Conder,

As we communicated to you in our letter dated March 16, 2022, PDD has determined that the proposed NorthPoint Development, LLC ("NorthPoint") project at the former AMC Headquarters at 14250 Plymouth Rd., Detroit, MI 48227 qualifies as a Tier 2 project under the Community Benefits Ordinance (CBO). This letter provides an update on the Tier 2 process and competition status for this project.

## I. Tier 2 Project Requirements

Sec. 12-8-4(a): The developer shall... (2) Partner with the Planning Director to address and mitigate negative impacts that the Tier 2 project may have on the community and local residents.

The Planning and Development Department (PDD) has worked closely with your team through PDD's Design Review process over the past six months to identify and address any negative impacts that the project might have on the surrounding community. The following documents our understanding of those issues and your responses to each:

- A. Buffering. Buffering will be provided around all parking areas, particularly where trailer parking and/or loading docks will be visible from the public right-of-way or neighboring residential areas. Off-site improvements to Mallet Playground and Shirley Greenway will be completed to enhance buffers and provide upgraded green space for the neighborhoods on either side of the property.
- B. Site Access and Circulation. Truck traffic will be routed primarily along Fullerton to the north, accessing the site from Hubbell to minimize truck traffic near homes. Access to the site from Plymouth will primarily be for visitors and/or employees.
- C. Parking, Loading, and Outdoor Storage. Landscaped buffers, detention areas, and/or a wall or fence will provide screening of truck parking areas and loading

- docks where noted above. Loading docks are oriented away from Plymouth so that the front façade is not dominated by truck bays.
- D. Building Form and Materials. Building materials and massing will be similar in design and quality to the precedent images submitted to PDD.
- E. Site Plan Review. The project still needs to complete site plan review. PDD review of the site plan is required prior to permitting submittal to BSEED. During that review, PDD will provide comment on any changes to the above as well as any outstanding items noted in our Design Review Comments dated November 11, 2021.

In addition, PDD participated in two public meetings led by NorthPoint to hear resident concerns and answer questions about the project. Community feedback and NorthPoint's responses from those meetings are documented in the Community Outreach Ordinance (COO) Report submitted to Detroit City Council on February 4, 2021.

# II. Next Steps

Should you agree that the above accurately reflects the project commitments discussed to date, please sign and return this letter to PDD to complete the Tier 2 process for this project.

Thank you for your investment and commitment to the City of Detroit and we look forward to continuing to work together towards the success of this project. Please reach out if you have any guestions.

Sincerely,

Antoine Bryant

Director, Planning and Development Department

CC: Luke Polcyn, Mayor's Office

Aaron Goodman, Planning and Development Department Julie Connochie, Planning and Development Department Kenyetta Bridges, Detroit Economic Growth Corporation Catherine Frazier, Detroit Economic Growth Corporation Jean Belanger, Detroit Economic Growth Corporation

II	II.	. А	ckn	ow	led	am	ent
						J	

Should NorthPoint Development, LLC agree with the commitments detailed in this letter, please sign and date below and return to my office through LaTia Searcy (<a href="lateral@detroitmi.gov">latsea@detroitmi.gov</a>) and copy Julie Connochie, Industrial Planner (<a href="mailto:julie.connochie@detroitmi.gov">julie.connochie@detroitmi.gov</a>) and Aaron Goodman, Community Benefits Ordinance Manager (<a href="mailto:goodmana@detroitmi.gov">goodmana@detroitmi.gov</a>).

tim Conder	3/31/2022
Signature	Date

Dear City of Detroit Councilmembers,

As a community member of District 7, I support the demolition of the AMC Headquarters, remediation of contamination, and construction of the new facility proposed by NorthPoint Development. I hope that the councilmembers will please take into consideration my endorsement for this project.

Sincerely,

 Bul C.B.	4/11/2Z
 Beverly C. Prowal Printed Name	
•	
belen route 370 fahoo. Com Email Address	,
11391 StRath MOOR	e e e e e e e e e e e e e e e e e e e
Home Address	

Dear City of Detroit Councilmembers,

As a community member of District 7, I support the demolition of the AMC Headquarters, remediation of contamination, and construction of the new facility proposed by NorthPoint Development. I hope that the councilmembers will please take into consideration my endorsement for this project.

Sincerely,

Home Address

Cynthu M Carter 4-11-2022 Signature Date
CYNTHIA M CARTER  Printed Name
Planner CMW @ Yahoo, Com Email Address
9951 Strath moor

February 4, 2022

Detroit City Council Coleman A. Young Municipal Center 2 Woodward Avenue #1310 Detroit, MI 48226

Dear City of Detroit Council Members:

RE: AMC- NorthPoint Development, LLC Proposal

I am writing this letter to request that you help our community by supporting the proposal by NorthPoint LLC to demolish and build a completely new building at the old AMC factory site located at 14250 Plymouth.

I have lived in this community since 1979 about 43 years. I have been the block club president of Thornton Street for most of those years. I am also the President of Paved Way Block Club. I was here when the factory was AMC and later when it was Chrysler. The buildings were maintained, and it was the jewel in our working-class community. This community had a Kmart on Plymouth. We had several grocery stores/cleaners/a veterinary clinic/name brand pizza places. It was a friendly community with varied businesses in the area.

Chrysler made the decision to move out. This whole area seemed to have declined. The building was bought by a man who destroyed the building and sold off the lots to various individuals. The parking lot at Shirley and Plymouth was turned into an illegal truck school. The large parking lot next to the building was illegally being used by a company that had about 20 to 30 or more semi-trucks spewing fumes and leaking oil into the ground.

In addition, the former owner allowed huge monstrous piles of some type of landfill to be put on the property in our residential community. I had to go to The Department of Environment, Great Lakes and Energy (EGLE) the Detroit District Office that was in the Cadillac Building on W. Grand Blvd to have them test the numerous piles of landfill. They tested the materials for me. The test was negative for dangerous chemicals, but the piles are unsightly and need to be removed. They also informed me the current owner was a recently convicted criminal and had been sentenced to 5 years in prison for the illegal things he did at the old AMC plant.

We are still dealing with horrible situations at that abandoned factory. We in the community are continually having to run off corporations and individuals who want to dump all kinds of debris on the sides and behind the plant.

This proposal is a win-win situation. The tower and the rest of the building cannot be saved. They were open to the elements and are now too far gone. A plaque can be put on site there to acknowledge the old building and the beloved tower. I do not see trying to keep this old, dilapidated building and tower because someone who does not live near the building has sentimental value about it. I also feel if some people want to save the building and tower why didn't they do this years ago?

One of the reasons that no other companies would buy the building is because of the asbestos situation. The asbestos needs to be removed. NorthPoint is a company that is experienced and can get the asbestos removed correctly.

The proposed new building is beautiful. The whole proposed plans are just wonderful. The parks will be improved. North Point has agreed to have green space around the area. There will be camera and upgraded lighting to help the community fight the huge amount of illegal dumping on Shirley Street.

But the most important thing is the jobs this project will bring. The location is close to the Plymouth and Schaefer bus lines. It is also close to the Jeffries freeway. People living in this community could walk to work. This plot of land is zoned for industrial use. This is an industrial use that the residents are happy with. The plant will also have employees paying taxes to help the City of Detroit.

To conclude: The City of Detroit is in a revival. This new plant will be this community's revival. Please help us and approve this proposal. If you have any questions for me, please contact me at 313 934-1790 (h) or 313 330 1183 (c).

Sincerely,

Reverend Cynthia Lowe Paved Way Block Club

Rev. apothia Louis

Dear City of Detroit Councilmembers,

As a community member of District 7, I support the demolition of the AMC Headquarters, remediation of contamination, and construction of the new facility proposed by NorthPoint Development. I hope that the councilmembers will please take into consideration my endorsement for this project.

Sincerely,	
Men	4/11/22
Signature	Date
Daphae M. Lee Printed Name	
INMARTIES @ ADL. COM	
Email Address	
11311 Strathmoo Det.	48227
Home Address	

Dear City of Detroit Councilmembers,

As a community member of District 7, I support the demolition of the AMC Headquarters, remediation of contamination, and construction of the new facility proposed by NorthPoint Development. I hope that the councilmembers will please take into consideration my endorsement for this project.

Sincerely,

Marilyn C. Wingrey 4-11-22 Signature Date

Merily DC Wingrey
Printed Name

<u>Celester Dameritech</u>, net

13974 BIRWOOD Detroit, Mi 48238 Home Address February 8, 2022

Detroit City Council
Coleman A. Young Municipal Center
2 Woodward Ave
#1340
Detroit, MI 48226

To the Members of The Detroit City Council,

On behalf of The Longacre Block Club, we lend our full support behind revitalizing The American Motors Building while also improving our neighborhood identity by cleaning up blight, raising home values and creating much needed job opportunities. We are excited about this initiative and look forward to supporting you in the near future.

Sincerely,

Mike Banks Longacre Block Club Vice President (313) 687-3687

Dear City of Detroit Councilmembers,

Sincerely,

As a community member of District 7, I support the demolition of the AMC Headquarters, remediation of contamination, and construction of the new facility proposed by NorthPoint Development. I hope that the councilmembers will please take into consideration my endorsement for this project.

Tatroisa Robinson	4-11-22
Signature	Date
Patricia Robinson	
Printed Name	
warriorheurt, pr Q gmail. Com Email Address	
Email Address	
11724 Coyle Detroit Mi	48227
Home Address	

Dear City of Detroit Councilmembers,

As a community member of District 7, I support the demolition of the AMC Headquarters, remediation of contamination, and construction of the new facility proposed by NorthPoint Development. I hope that the councilmembers will please take into consideration my endorsement for this project.

Sincerely,	
Roca Philon 4/11/2022  Signature Date 4/11/2022	
Roger Gibson Printed Name	
Email Address  Final Address  Final Address  Final Address	`
Home Address	

Dear Members of the Detroit City Council,

As a community leader in the district "7", I support the American Motors Building coming down due to all the negativity that this building has brought to our communities over the years. When driving pass, the deliberated AMC site over the years, I watched it close down and financially destroy our businesses, communities, and neighborhoods. It started the revolving movement for the whole city. It was one of the largest business corporations in Detroit. The residents who live in our communities went to bed crying due to the horrible changes on Plymouth Road and the nightmares that led to broken hearts; to see their favor businesses has close and move away. Some of the residents have moved out of the community. Some stayed so they can tell what it used to be like on Plymouth Road, waiting for things to get better again. As far as my concern the residents that stayed in their homes and fought for their neighborhoods and communities were the ones that were punished and suffered the most.

Demolish the AMC building and ground so we don't have anything to remind us of the years of the building that drove down the value of our homes in our communities. The AMC over the years helped build our community up with new businesses moving in; but when they left and move to Southfield Michigan all the businesses close their doors and left. When they left our community, we didn't get new business. The AMC building became empty and destroyed by scrappers releasing dangerous toxins in our communities and then became an illegal dumping ground. This brought more blight to our communities. Across the GMC building site our children play in the park; they see what going on, we owe them a better quality of life. We want a safe, clean, and prosperous community. Tear the building down for our children, grandchildren and for our futures families. This is our responsibility to make sure we all make the right decision for our futures.

I also support new jobs in Detroit. Detroit was once the largest cities in the United States. Not now. We have to be capable of growth. Our new generation doesn't want to live in an old fashioned, dysfunctional city. Everyone wants to feel safe and secure. We need to bring jobs, cultures, and inspired communities in Detroit and keep our children and residents' living here. Detroit has too many old abandoned structures. We need to build new building s and shopping areas, new water pipes for new businesses. We have to be comparable to the suburbs including infrastructure improvement. Please start with the AMC building site we don't need 1920 pipes and wires. I welcome all the developments to Detroit that will bring quality and economic stability to the communities. New Developments is a great opportunity for Detroit. Thank you.

Shirley Rankin- Evergreen Block Club/Garden- President and Executive Director

**Warrendale Community Organization- Board Member** 

**Warrendale Worries Radio Patrol-Patroller** 

**Cody Rouge Community Action Alliance- Member** 

**Community Volunteer Leader** 

Phone- (313) 248-818-1952

Email- s-rankin22@hotmail.com

## An open letter from the AMC-area community to Crain's Detroit Business

# The AMC Building needs to be saved? Hey Crain's, what about the neighbors long-suffering in its shadows?

When Mayor Duggan and our local city, county, and state officials announced last week that the crumbling AMC building would finally be cleaned up and a new business employing hundreds would be built in its place, the joy in our neighborhoods was indescribable.

For many years, that monstrous abandoned AMC site has devastated our community, driving down the home values of those who stayed, crippling any effort to rebuild commercial businesses on Plymouth, and permanently affecting our children's view of the neighborhood where they are being raised.

That's why we were shocked and angered by the insensitive Crain's Editorial: "The AMC Complex is Worth Saving." The families who have suffered for decades from the decay of the AMC site read with disbelief Crain's romantic description of this "Art-Deco neighborhood landmark."

So whose history is Crain's demanding we preserve?

The history told by the many multi-generational families who live here is very different. This complex was originally built in the 1920's in what was then a white-only section of Detroit, where racial segregation was enforced by restrictive deed covenants and "citizen improvement" associations.

When black residents began migrating to this neighborhood, corporate investment fled. As Mayor Coleman A. Young was being elected Detroit's first Black Mayor in 1973, AMC suddenly announced it was moving its headquarters to a new building it was constructing in Southfield. The message was clear.

That 1.5 million square foot building steadily emptied in the years that followed, choking the economic vitality from our once-proud Plymouth corridor. The small businesses and shops that defined our neighbored started closing, one after another. So many residents were driven out, local schools closed, further depressing the community.

When Chrysler moved the final employees out in 2009, we thought our neighborhood had hit bottom. We were wrong.

Chrysler sold the property to a chop shop operator who began rapidly stripping the building of every bit of steel, copper, and other material of value. We literally watched this giant hulk crumble before our eyes.

That owner scrapped the building so recklessly, he released high levels of asbestos, refrigerator coolant, and other dangerous toxins into our neighborhood. He was stopped only by a federal conviction and two-year prison sentence for spewing illegal air pollutants.

When the building owner was sentenced to prison in 2013, we thought our neighborhood had hit rock bottom. We were wrong.

The site was left totally abandoned and quickly became Detroit's center of illegal dumping, with trucks coming in and out all hours of the night. Our children's neighborhood park looked directly into the AMC property and 30 acres of unspeakable blight. With Detroit in bankruptcy and a \$10 million estimated AMC clean-up bill, our neighborhood felt completely abandoned.

This is our history of the "neighborhood landmark" Crain's wants to preserve. It's a history of environmental racism.

But in recent years, hope emerged. Mayor Duggan got control of the site, began removing the illegal dumping, acquired 8 acres of another adjacent abandoned site, and announced an agreement with a developer who will spend their money for the \$10 million clean-up, bringing a major new employer to our neighborhood.

Our excitement grew when we learned the new buyer was NorthPoint, the company that earlier this year demolished the 1 million square foot abandoned Cadillac Stamping plant on Conner. The demolition was done by a Black-owned company employing Detroiters. On that site is already rising a new Lear seating plant with 400 good paying jobs with benefits. Most importantly, all of those 400 jobs will be offered first to Detroiters.

With NorthPoint's track record, we can expect a site of terrible blight to soon become a site of real opportunity for our residents.

Crain's remained completely silent for decades as our neighborhood suffered from the deterioration of the AMC site. Now that we finally have hope, Crain's speaks up. But not for safety and well-being of our residents.

So we are going to speak up loudly and clearly for ourselves: our lives matter. Our children's futures matter. They matter more than saving a crumbling, segregation-era, abandoned building.

We won't sit by while outsiders who couldn't find our neighborhood without a map, presume to tell us how much we should value their precious "Art-deco neighborhood landmark."

#### Sincerely,

Karen Whitsett, State Representative
Leela Hughes, Paveway Block Club
Rev. Cynthia Lowe, Paveway Block Club
Willie Dickerson, Pride Area Community Association
Police Commissioner William Davis, Barton McFarland
Loraine Dixon, Manor Community Association
Gregory Waller, Cheyenne Mackenzie Littlefield Block Club
Pastor QuanTez Pressley, Third New Hope Baptist Church
Mike Saad, Starters Bar & Grill
Pastor Everette Jennings, New Providence Baptist Church
Marcia George, Rutland Plymouth through Chicago Association
Shirley Rankin, Evergreen Block Club
Sylvia Roland, Greenview Block Club
Veronica Armstead, Brace Street Block Club
Angy Webb, Joy Community Association

February 8, 2022

**Detroit City Council**Coleman A. Young Municipal Center
2 Woodward Ave
#1340
Detroit, MI 48226

To the Esteemed Members of the Detroit City Council,

I am writing this letter to express my support for the efforts to redevelop the old American Motors Building, a project that in turn, will improve our neighborhoods and provide good paying jobs to our fellow Detroiters. As the President of Greenview (Warren and Sawyer) Block Club I can tell you that the members of our community work very hard every day for change. We believe in unity, in coming together to create a community that enables everyone to thrive. An effort like this is exactly what we've been striving towards and I am not the only one who is relieved to finally see it coming to fruition.

When I first heard that the old American Motors Building would finally be coming down, I was overjoyed. As a longtime member of this community, I've seen firsthand the devastation that the crumbling AMC Building has brought with it. What was indeed, once a beautiful building and a center of economic life in our community has become an eyesore and an environmental catastrophe, harming the health of those of us who live nearby. As local businesses and schools closed, the building was carelessly ransacked – scrapped for useful metals and materials. In doing so, toxins and pollutants were released into the air and soil, including asbestos and even refrigerator coolant. When the scrappers finally moved out, the building became a site for illegal dumping, the blight getting worse by the day. As the years went on, we watched as the situation only became more and more dire.

But with the news that NorthPoint would be moving in to not only take control of the site but demolish it entirely and rebuild something new in its place, I was absolutely ecstatic. Not only has this company completed impressive projects at other sites in the past, but they've also shown to have a good track record of hiring local employees to complete the job. While this new development will bring beauty and new hope to our neighborhood, it will also bring new jobs and opportunities to Detroiters, and I couldn't be more excited.

In summary, this important effort by the City of Detroit in partnership with NorthPoint is one that will bring nothing but good to our community. This project is one that is long overdue. It's time to demolish the abandoned American Motors Building so that something new can be built in its place, something that will bring new jobs to our fellow Detroiters, new opportunities for our children, and new hope for our community. This is the start of something great for our neighborhood, and I am in full support of the redevelopment of the AMC Complex for a brighter and more prosperous future. If you have any questions, I can be reached at (313) 673-1338 and <a href="mailto:mrs.successful@yahoo.com">mrs.successful@yahoo.com</a>.

Sincerely,

Sylvia Roland President of Greenview (Warren and Sawyer) Block Club

## Dear Sir/Madam:

My name is Veronica Armstead, President of the Brace Street Block Club. I would first like to thank Representative Karen Whitsett for all her hard work and diligence working with District 7 to bring a safe, clean and uplifting environment to our community.

As a community leader my block club and myself, which includes over 200 residents agree with the demolishment of the AMC building and the possibility of new jobs for Detroiters with the reconstruction of new businesses in its place.

Please let this letter serve as written support of the efforts of Representative Karen Whitsett connected to this project.

Thank you.

Veronica Armstead, President Brace Street Block Club

cc: file

Dear City of Detroit Councilmembers,

As a community member of District 7, I support the demolition of the AMC Headquarters, remediation of contamination, and construction of the new facility proposed by NorthPoint Development. I hope that the councilmembers will please take into consideration my endorsement for this project.

Sincerely,

Willie E. Dickerson

Signature

Date

Willie E. DICKERSON

PACEPRESIDENT @ YAhoo- Com Email Address

12223 HAYWell 48227

# ATTACHMENT E

# **Estimated Cost of Eligible Activities Table**

# **ESTIMATED COST OF ELIGIBLE ACTIVITIES**

Description of Eligible Activities	<b>Estimated Cost</b>
EGLE Eligible Activities	
Baseline Environmental Assessment Activities	\$300,000
2. Department Specific Activities – transportation and	\$11,675,873
disposal of contaminated soils, vapor mitigation	
system (local only), storm water management, UST	
removal and associated product disposal under	
Parts 211 and 213, and oversight/project	
management	
Subtotal EGLE Eligible Activities	\$11,975,873
3. Contingency (15%) – Excludes BEA Costs	\$1,751,381
4. Brownfield/Work Plan Preparation, Development	
and Implementation	\$15,000
Total EGLE Eligible Activities	\$13,742,254
MSF Eligible Activities	
5. Demolition and Lead and Asbestos Abatement	\$14,470,000
6. Site Preparation – dewatering, temporary fencing,	\$1,000,000
temporary security, temporary traffic control,	
temporary facility, clearing and grubbing, mass	
grading and land balancing, staking, erosion	
control, geotechnical testing, utility relocation	
7. Infrastructure Improvements – Sidewalks,	\$1,000,000
curb/gutter, landscaping and street/road	
improvements in the public ROW	
Subtotal MSF Eligible Activities	\$16,470,000
8. Contingency (15%)	\$2,470,500
9. Brownfield/Work Plan Preparation, Development	
and Implementation	\$15,000
Total MSF Eligible Activities	\$18,955,500
Total Estimated Cost of Eligible Activities	4.5
Conducted by Developer*	\$32,697,754
10. State Brownfield Revolving Fund	\$1,232,594
11. DBRA Administrative Fees	\$4,064,311
12. Local Brownfield Revolving Fund	\$0
*Project is applying for an EGLE Grant in the amount of \$1,000,000 and any	\$37,994,659

<sup>\*</sup>Project is applying for an EGLE Grant in the amount of \$1,000,000 and any eligible costs covered by Grant funds will not be submitted for reimbursement under this Plan. Developer is requesting reimbursement of the \$32,697,754 while projected TIF reimbursement in the Plan is \$21,798,503.

# ATTACHMENT F

# **TIF Tables**

	Estimated Taxable Value (TV) Incr	ease Rate: 1.	.00%							PA ·	198 Abatement Per	iod									
		Plan Year	1	2	3	4	5	6	7	8	9	10	11	12	13	14	15	16	17	18	19
	Cale	endar Year	2022	2023	2024	2025	2026	2027	2028	2029	2030	2031	2032	2033	2034	2035	2036	2037	2038	2039	2040
	Base Taxa	ble Value \$	14,256 \$	14,256 \$	14,256	14,256 \$	14,256 \$	14,256 \$	14,256 \$	14,256 \$	14,256 \$	14,256 \$	14,256 \$	14,256 \$	14,256 \$	14,256 \$	14,256 \$	14,256 \$	14,256 \$	14,256 \$	14,256
	Estimate	ed New TV \$	14,256 \$	14,256 \$	14,256	14,560,000 \$	14,705,600 \$	14,852,656 \$	15,001,183 \$	15,151,194 \$	15,302,706 \$	15,455,733 \$	15,610,291 \$	15,766,394 \$	15,924,058 \$	16,083,298 \$	16,244,131 \$	16,406,572 \$	16,570,638 \$	16,736,345 \$	16,903,708
Inc	cremental Difference (New TV	- Base TV) \$	- \$	- \$	- 5	14,545,744 \$	14,691,344 \$	14,838,400 \$	14,986,927 \$	15,136,938 \$	15,288,450 \$	15,441,477 \$	15,596,035 \$	15,752,138 \$	15,909,802 \$	16,069,042 \$	16,229,875 \$	16,392,316 \$	16,556,382 \$	16,722,089 \$	16,889,452
School Capture	Millage Rate																				
State Education Tax (SET)	6.0000	\$	- \$	- \$	- 5	87,274 \$	88,148 \$	89,030 \$	89,922 \$	90,822 \$	91,731 \$	92,649 \$	93,576 \$	94,513 \$	95,459 \$	96,414 \$	97,379 \$	98,354 \$	99,338 \$	100,333 \$	101,337
School Operating Tax	16.8579	\$	<u> </u>	- \$	- 5	122,605 \$	123,833 \$	125,072 \$	126,324 \$	127,588 \$	128,866 \$	130,155 \$	131,458 \$	132,774 \$	134,103 \$	135,445 \$	136,801 \$	276,340 \$	279,106 \$	281,899 \$	284,721
School To	otal 22.8579	\$	- \$	- \$	-	209,880 \$	211,981 \$	214,103 \$	216,246 \$	218,410 \$	220,596 \$	222,804 \$	225,034 \$	227,287 \$	229,562 \$	231,859 \$	234,180 \$	374,694 \$	378,444 \$	382,232 \$	386,057
<u>Local Capture</u>	Millage Rate																				
City General Op	19.9520	\$	- \$	- \$	- 5	145,108 \$	146,561 \$	148,028 \$	149,510 \$	151,006 \$	152,518 \$	154,044 \$	155,586 \$	157,143 \$	158,716 \$	160,305 \$	161,909 \$	327,059 \$	330,333 \$	333,639 \$	336,978
Wayne County Op	5.6347	\$	- \$	- \$	- (		41,391 \$	41,805 \$	42,223 \$	42,646 \$	43,073 \$	43,504 \$	43,939 \$	44,379 \$	44,823 \$	45,272 \$	45,725 \$	92,366 \$	93,290 \$	94,224 \$	95,167
Huron Clinton MA	0.2089	\$	- \$	- \$	- 5	1,519 \$	1,535 \$	1,550 \$	1,565 \$	1,581 \$	1,597 \$	1,613 \$	1,629 \$	1,645 \$	1,662 \$	1,678 \$	1,695 \$	3,424 \$	3,459 \$	3,493 \$	-
Wayne County Jail	0.9358	\$	- \$	- \$	- 9	6,806 \$	6,874 \$	6,943 \$	7,012 \$	7,083 \$	7,153 \$	7,225 \$	7,297 \$	7,370 \$	7,444 \$	7,519 \$	7,594 \$	15,340 \$	15,493 \$	15,649 \$	15,805
Library	4.6307	\$	- \$	- \$	- 9		34,016 \$	34,356 \$	34,700 \$	35,047 \$	35,398 \$	35,752 \$	36,110 \$	36,472 \$	36,837 \$	37,205 \$	37,578 \$	75,908 \$	76,668 \$	77,435 \$	78,210
Wayne County Parks	0.2453	\$	- \$	- \$	- 5	1,784 \$	1,802 \$	1,820 \$	1,838 \$	1,857 \$	1,875 \$	1,894 \$	1,913 \$	1,932 \$	1,951 \$	1,971 \$	1,991 \$	4,021 \$	4,061 \$	4,102 \$	4,143
Wayne County Community College	3.2378	\$	- \$	- \$	- 5	23,548 \$	23,784 \$	24,022 \$	24,262 \$	24,505 \$	24,750 \$	24,998 \$	25,248 \$	25,501 \$	25,756 \$	26,014 \$	26,275 \$	53,075 \$	53,606 \$	54,143 \$	54,685
Wayne County	0.9873	\$	- \$	- \$	- 5	7,181 \$	7,252 \$	7,325 \$	7,398 \$	7,472 \$	7,547 \$	7,623 \$	7,699 \$	7,776 \$	7,854 \$	7,932 \$	8,012 \$	16,184 \$	16,346 \$	16,510 \$	16,675
County ISD Spec Ed	3.3596	\$	- \$	- \$	- 9	24,434 \$	24,679 \$	24,926 \$	25,175 \$	25,427 \$	25,682 \$	25,939 \$	26,198 \$	26,460 \$	26,725 \$	26,993 \$	27,263 \$	55,072 \$	55,623 \$	56,180 \$	56,742
County ISD Enhancement	1.9962	\$	• •	- \$	- 9		14,663 \$	14,810 \$	14,958 \$	15,108 \$	15,259 \$	15,412 \$	15,566 \$	15,722 \$	15,880 \$	16,039 \$	16,199 \$	32,722 \$	33,050 \$	33,381 \$	· · · · · · · · · · · · · · · · · · ·
County ISD Oper	0.0962		<u> </u>	- \$	- 9	5 700 \$	707 \$	714 \$	721 \$	728 \$	735 \$	743 \$	750 \$	758 \$	765 \$	773 \$	781 \$	1,577 \$	1,593 \$	1,609 \$	1,625
Local To	otal 41.2845	\$	- \$	- \$	- 5	300,257 \$	303,262 \$	306,298 \$	309,364 \$	312,460 \$	315,588 \$	318,747 \$	321,937 \$	325,160 \$	328,414 \$	331,701 \$	335,021 \$	676,749 \$	683,522 \$	690,363 \$	697,273
Non-Capturable Millages	Millage Rate																				
Zoo Authority	0.0997	\$	- \$	- \$	- 5	725 \$	732 \$	740 \$	747 \$	755 \$	762 \$	770 \$	777 \$	785 \$	793 \$	801 \$	809 \$	1,634 \$	1,651 \$	1,667 \$	1,684
Art Institute	0.1995	\$	- \$	- \$	- 5	1,451 \$	1,465 \$	1,480 \$	1,495 \$	1,510 \$	1,525 \$	1,540 \$	1,556 \$	1,571 \$	1,587 \$	1,603 \$	1,619 \$	3,270 \$	3,303 \$	3,336 \$	3,369
School Debt	13.0000	\$	- \$	- \$	- (	94,547 \$	95,494 \$	96,450 \$	97,415 \$	98,390 \$	99,375 \$	100,370 \$	101,374 \$	102,389 \$	103,414 \$	104,449 \$	105,494 \$	213,100 \$	215,233 \$	217,387 \$	219,563
City Debt	9.0000	\$	<u> - \$</u>	<u>-</u> \$		65,456 \$	66,111 \$	66,773 \$	67,441 \$	<u>68,116</u> \$	68,798 \$	69,487 \$	70,182 \$	70,885 \$	71,594 \$	72,311 \$	73,034 \$	147,531 <b>\$</b>	149,007 \$	150,499 \$	152,005
Total Non-Capturable Ta	xes 22.2992	\$	- \$	- \$	- 1	\$ 162,179 \$	163,803 \$	165,442 \$	167,098 \$	168,771 \$	170,460 \$	172,166 \$	173,890 \$	175,630 \$	177,388 \$	179,163 \$	180,957 \$	365,536 \$	369,194 \$	372,889 \$	376,621
Total Tax Increm	ent Revenue (TIR) Available fo	or Capture \$	s - \$	- \$	- !	5 510,137 \$	515,243 \$	520,400 \$	525,609 \$	530,871 \$	536,184 \$	541,551 \$	546,972 \$	552,446 \$	557,976 \$	563,561 \$	569,201 \$	1,051,443 \$	1,061,966 \$	1,072,595 \$	1,083,330

Footnotes: Assumes new taxable value based on proposed build out, plus 1% annual inflation increases thereafter Assumes millage rate remains the same Assumes 12yr PA 198 Abatement w/out 6 mill SET

	Estimated Taxable Value (TV) Increase Rate:																
		Plan Year	20	21	22	23	24	25	26	27	28	29	30	31	32	33	TOTAL
		Calendar Year	2041	2042	2043	2044	2045	2046	2047	2048	2049	2050	2051	2052	2053	2054	
	В	ase Taxable Value \$	14,256 \$	14,256 \$	14,256 \$	14,256 \$	14,256 \$	14,256 \$	14,256	\$ 14,256	\$ 14,256	\$ 14,256 \$	14,256 \$	14,256 \$	14,256 \$	14,256	\$ 14,256
		Estimated New TV \$	17,072,745 \$	17,243,473 \$	17,415,907 \$	17,590,066 \$	17,765,967 \$	17,943,627 \$	18,123,063	\$ 18,304,294	\$ 18,487,336	\$ 18,672,210 \$	18,858,932 \$	19,047,521 \$	19,237,996 \$	19,430,376	\$ 19,430,376
	Incremental Difference (	(New TV - Base TV) \$	17,058,489 \$	17,229,217 \$	17,401,651 \$	17,575,810 \$	17,751,711 \$	17,929,371 \$	18,108,807	\$ 18,290,038	\$ 18,473,080	\$ 18,657,954 \$	18,844,676 \$	19,033,265 \$	19,223,740 \$	19,416,120	\$ 19,416,120
School Capture	Millage Rate																
State Education Tax (SET)	6.0000	\$	102,351 \$	103,375 \$	104,410 \$	105,455 \$	106,510 \$	107,576 \$	108,653	\$ 109,740	\$ 110,838	\$ 111,948 \$	113,068 \$	114,200 \$	115,342 \$	116,497	\$ 3,036,242
School Operating Tax	16.8579		287,570 \$		293,355 \$	296,291 \$	299,257 \$	302.252 \$	305,276	· · · · · · · · · · · · · · · · · · ·	· · · · · · · · · · · · · · · · · · ·		317,682 \$		324.072 \$	327,315	\$ 6,975,753
	ol Total 22.8579		389,921 \$		397,765 \$	401,746 \$			413,929						439,414 \$	443,812	
																ī	
<u>Local Capture</u>	Millage Rate																
City General Op	19.9520		340,351 \$	343,757 \$	347,198 \$	350,673 \$	354,182 \$	357,727 \$	361,307	\$ 364,923	\$ 368,575	\$ 372,263 \$	375,989 \$	379,752 \$	383,552 \$	387,390	\$ 8,256,083
Wayne County Op	5.6347	<del>_</del>	96,119 \$	97,081 \$	98,053 \$	99,034 \$	100,026 \$	101,027 \$	102,038	\$ 103,059	\$ 104,090	\$ 105,132 \$	106,184 \$	107,247 \$	108,320 \$	109,404	\$ 2,331,623
Huron Clinton MA	0.2089		3,564 \$	3,599 \$	3,635 \$	3,672 \$	3,708 \$	3,745 \$	3,783	\$ 3,821	\$ 3,859	\$ 3,898 \$	3,937 \$	3,976 \$	4,016 \$	4,056	\$ 86,442
Wayne County Jail	0.9358	\$	15,963 \$	16,123 \$	16,284 \$	16,447 \$	16,612 \$	16,778 \$	16,946	\$ 17,116	\$ 17,287	\$ 17,460 \$	17,635 \$	17,811 \$	17,990 \$	18,170	\$ 387,231
Library	4.6307	\$	78,993 \$	79,783 \$	80,582 \$	81,388 \$	82,203 \$	83,026 \$	83,856	\$ 84,696	\$ 85,543	\$ 86,399 \$	87,264 \$	88,137 \$	89,019 \$	89,910	\$ 1,916,171
Wayne County Parks	0.2453	\$	4,184 \$	4,226 \$	4,269 \$	4,311 \$	4,354 \$	4,398 \$	4,442	\$ 4,487	\$ 4,531	\$ 4,577 \$	4,623 \$	4,669 \$	4,716 \$	4,763	\$ 101,504
Wayne County Community Colleg	je 3.2378	\$	55,232 \$	55,785 \$	56,343 \$	56,907 \$	57,476 \$	58,052 \$	58,633	\$ 59,219	\$ 59,812	\$ 60,411 \$	61,015 \$	61,626 \$	62,243 \$	62,866	\$ 1,339,793
Wayne County	0.9873	\$	16,842 \$	17,010 \$	17,181 \$	17,353 \$	17,526 \$	17,702 \$	17,879	\$ 18,058	\$ 18,238	\$ 18,421 \$	18,605 \$	18,792 \$	18,980 \$	19,170	\$ 408,542
County ISD Spec Ed	3.3596	\$	57,310 \$	57,883 \$	58,463 \$	59,048 \$	59,639 \$	60,236 \$	60,838	\$ 61,447	\$ 62,062	\$ 62,683 \$	63,311 \$	63,944 \$	64,584 \$	65,230	\$ 1,390,193
County ISD Enhancement	1.9962	! \$	34,052 \$	34,393 \$	34,737 \$	35,085 \$	35,436 \$	35,791 \$	36,149	\$ 36,511	\$ 36,876	\$ 37,245 \$	37,618 \$	37,994 \$	38,374 \$	38,758	\$ 826,022
County ISD Oper	0.0962	<u>\$</u>	1,641 \$	1,657 \$	1,674 \$	1,691 \$	1,708 \$	1,725 \$	1,742	\$ 1,760	\$ 1,777	\$ 1,79 <u>5</u>	1,813 \$	1,831 \$	1,849 \$	1,868	\$ 39,807
Loca	al Total 41.2845	\$	704,251 \$	711,300 \$	718,418 \$	725,609 \$	732,871 \$	740,205 \$	747,613	\$ 755,095	\$ 762,652	\$ 770,284 \$	777,993 \$	785,779 \$	793,643 \$	801,585	\$ 17,083,413
Non-Capturable Millages	Millage Rate																
Zoo Authority	0.0997	\$	1,701 \$	1,718 \$	1,735 \$	1,752 \$	1,770 \$	1,788 \$	1,805	\$ 1,824	\$ 1,842	\$ 1,860 \$	1,879 \$	1,898 \$	1,917 \$	1,936	\$ 41,256
Art Institute	0.1995	\$	3,403 \$	3,437 \$	3,472 \$	3,506 \$	3,541 \$	3,577 \$	3,613	\$ 3,649	\$ 3,685	\$ 3,722 \$	3,760 \$	3,797 \$	3,835 \$	3,874	\$ 82,553
School Debt	13.0000	\$	221,760 \$	223,980 \$	226,221 \$	228,486 \$	230,772 \$	233,082 \$	235,414	\$ 237,770	\$ 240,150	\$ 242,553 \$	244,981 \$	247,432 \$	249,909 \$	252,410	\$ 5,379,364
City Debt	9.0000		153,526 \$	155,063 \$	156,615 \$	158,182 \$	159,765 \$	161,364 \$	162,979	\$ 164,610	\$ 166,258	\$ 167,922 <b>\$</b>	169,602 \$	171,299 \$	173,014 \$	174,745	\$ 3,724,175
Total Non-Capturable	e Taxes 22.2992	\$	380,391 \$	384,198 \$	388,043 \$	391,927 \$	395,849 \$	399,811 \$	403,812	\$ 407,853	\$ 411,935	\$ 416,057 \$	420,221 \$	424,427 \$	428,674 \$	432,964	\$ 9,227,348
																I	
						4 407 055	4 400 (07 4										

Total Tax Increment Revenue (TIR) Available for Capture \$ 1,094,172 \$ 1,105,123 \$ 1,116,184 \$ 1,127,355 \$ 1,138,637 \$ 1,150,033 \$ 1,161,542 \$ 1,184,908 \$ 1,196,766 \$ 1,208,743 \$ 1,208,743 \$ 1,220,839 \$ 1,233,057 \$ 1,245,397 \$ 27,095,408

Footnotes:
Assumes new taxable value based on proposed build out, plus 1% annual inflation increases thereafter
Assumes millage rate remains the same
Assumes 12yr PA 198 Abatement w/out 6 mill SET

Developer Maximum Reimburseme	ent Proportional	chool & Local Taxes	L	ocal-Only Taxes	Total
State	40.3%	\$ 8,779,401	\$	-	\$ 8,779,401
Local	59.7%	\$ 13,019,102	\$	-	\$ 13,019,102
TOTAL		\$ 21,798,503			\$ 21,798,503
EGLE		\$ 9,161,503	\$	-	\$ 9,161,503
MSF		\$ 12,637,000	\$	-	\$ 12,637,000

Estimated Total Years of Plan:

\$ 27,095,408 **Estimated Capture** Administrative Fees \$ 4,064,311 State Revolving Fund \$ 1,232,594 LBRF \$ -

L				<u> </u>	12,007,000	·	\$ 12,007,000		P/	A 198 Abatment	Period									
		2022		2023	2024	2025	2026	2027	2028	2029	2030	2031	2032	2033	2034	2035	2036	2037	2038	2039
Total State Incremental Revenue		\$	- \$	- \$	-	\$ -	\$ 209,880	\$ 211,981	\$ 214,103 \$	216,246 \$	218,410 \$	220,596 \$	222,804	225,034 \$	227,287 \$	229,562 \$	231,859	\$ 234,180	\$ 374,694	\$ 378,4
State Brownfield Revolving Fund (50% of SET)		\$	- \$	- \$	-	\$ -	\$ (43,637)	\$ (44,074)	(44,515) \$	(44,961) \$	(45,411) \$	(45,865) \$	(46,324) \$	(46,788) \$	(47,256) \$	(47,729) \$	(48,207)	\$ (48,690)	\$ (49,177)	\$ (49,6
State TIR Available for Reimbursement		\$	- \$	- \$	-	\$ -	\$ 166,243	\$ 167,907	169,587 \$	171,285 \$	172,999 \$	174,731 \$	176,480	178,246 \$	180,030 \$	181,832 \$	183,652	\$ 185,490	\$ 325,517	\$ 328,7
Total Local Incremental Revenue		\$	- \$	- \$	-	\$ -	\$ 300,257	\$ 303,262	306,298 \$	309,364 \$	312,460 \$	315,588 \$	318,747	321,937 \$	325,160 \$	328,414 \$	331,701	\$ 335,021	\$ 676,749	\$ 683,5
BRA Administrative Fee (15%)		\$	- \$	- \$	-	\$ -	\$ (76,521)	\$ (77,286)	(78,060) \$	(78,841) \$	(79,631) \$	(80,428) \$	(81,233) \$	(82,046) \$	(82,867) \$	(83,696) \$	(84,534)	(85,380)	\$ (157,716)	\$ (159,2
Local TIR Available for Reimbursement		\$	- \$	- \$	-	\$ -	\$ 223,736	\$ 225,976	\$ 228,238 \$	230,522 \$	232,830 \$	235,160 \$	237,514	239,891 \$	242,293 \$	244,718 \$	247,167	\$ 249,641	\$ 519,032	\$ 524,2
Total State & Local TIR Available		\$	- \$	- \$	-	\$ -	\$ 389,979	\$ 393,883	397,825 \$	401,807 \$	405,829 \$	409,891 \$	413,994	418,138 \$	422,323 \$	426,550 \$	430,819	\$ 435,131	\$ 844,549	\$ 853,0
DEVELOPER	Beginning Balance																			
DEVELOPER Reimbursement Balance		\$ 32,697.7	7E 1   ¢	22 407 7E4 ¢	22 407 754	¢ 22 407 7E4	¢ 22 407 7E4	¢ 22 207 77E	¢ 21 012 002   ¢	` 21 E14 047   ¢	21 111 240 6	20 700 421 6	* 20 200 E20   0	` 20 001 E1E   ¢	20 164 100 ¢	29,044,085 \$	20 417 525	¢ 20 104 71E	¢ 27 7E1 E04	¢ 24 007
DEVELOPER Reinibursement Balance	φ 32,071,134	\$ 32,091,7	734 J	32,097,734 \$	32,097,734	\$ 32,097,734	\$ 32,097,734	\$ 32,307,773	β 31,913,092   Φ	31,310,007 \$	31,114,200   \$	30,700,431 4	30,270,337	5 29,004,040   \$	29,400,400   \$	29,044,000 \$	20,017,030	\$ 20,100,713	\$ 27,731,364	\$ 20,907,
MSF Non-Environmental Costs	\$ 18,955,500	\$ 18,955,5			18,955,500	\$ 18,955,500		\$ 18,729,422										, -,,	, .,, .	, ,,,,,,,
State Tax Reimbursement		\$ -	- \$	- \$	-	\$ -	\$ 96,374	\$ 97,339	98,313 \$	99,297 \$	100,291 \$	101,295 \$	102,309	103,333 \$	104,367 \$	105,412 \$	106,467	107,532	\$ 188,708	\$ 190,5
Local Tax Reimbursement		Ψ	- \$	- \$		Ψ	\$ 129,704									141,867 \$	143,287			
Total MSF Reimbursement Balance		\$ 18,955,5	500   \$	18,955,500 \$	18,955,500	\$ 18,955,500	\$ 18,729,422	\$ 18,501,081	\$ 18,270,454   \$	18,037,519 \$	17,802,252 \$	17,564,630 \$	17,324,630	\$ 17,082,228   \$	16,837,399 \$	16,590,120   \$	16,340,366	\$ 16,088,113	\$ 15,598,512	\$ 15,104,0
EGLE Environmental Costs	\$ 13,742,254	\$ 13,742,2	254 \$	13,742,254 \$	13,742,254	\$ 13,742,254	\$ 13,742,254	\$ 13,578,353	\$ 13,412,812   \$	3 13,245,613 \$	13,076,741 \$	12,906,179 \$	12,733,909	12,559,915 \$	12,384,180 \$	12,206,685 \$	12,027,414	\$ 11,846,349	\$ 11,663,471	\$ 11,308,
State Tax Reimbursement		\$ -	- \$	- \$	-	\$ -	\$ 69,869	\$ 70,568	71,274 \$	71,988 \$	72,708 \$	73,436 \$	74,171	74,914 \$	75,663 \$	76,421 \$	77,186	77,958	\$ 136,809	\$ 138,1
Local Tax Reimbursement		\$ -	. \$	- \$	-	\$ -	\$ 94,032	\$ 94,973	95,924 \$	96,884 \$	97,854 \$	98,834 \$	99,823	100,822 \$	101,831 \$	102,850 \$	103,880	104,919	\$ 218,140	\$ 220,3
Total EGLE Reimbursement Balance		\$ 13,742,2	254 \$	13,742,254 \$	13,742,254	\$ 13,742,254	\$ 13,578,353	\$ 13,412,812	\$ 13,245,613 \$	\$ 13,076,741 \$	\$ 12,906,179 \$	12,733,909 \$	12,559,915	\$ 12,384,180 \$	12,206,685 \$	12,027,414 \$	11,846,349	\$ 11,663,471	\$ 11,308,523	\$ 10,950,0
Local Only Costs		\$	- \$	- \$	-	\$ -	\$ -	\$ - :	\$ -   \$	-   \$	-   \$	-   \$	- 5	- \$	-   \$	- \$	-	\$ -	\$	\$
Local Tax Reimbursement		\$ -		\$	-	\$ -	\$ -	\$ - 5	- \$	- \$	- \$	- \$	- \$	- \$	- \$	- \$	- ;	-	\$ - :	\$ -
Total Local Only Reimbursement Balance		\$	- \$	- \$	-	\$ -	\$ -	\$ - :	\$ -   \$	-   \$	-   \$	-   \$	-   \$	- \$	-   \$	-   \$	-	\$ -	\$ -	\$
Total Annual Developer Reimbursement		\$	- \$	- \$	-	\$ -	\$ 389,979	\$ 393,883	\$ 397,825 \$	401,807 \$	405,829 \$	409,891	413,994	418,138 \$	422,323 \$	426,550 \$	430,819	\$ 435,131	\$ 844,549	\$ 853,0
LOCAL BROWNFIELD REVOLVING FUN																				
LBRF Deposits *		\$	- \$	- \$	-	\$ -	\$ -	\$ - 5	- \$	- \$	- \$	- \$	- \$	- \$	- \$	- \$	- :	-	\$ -	\$
State Tax Capture	\$ -	\$	-   \$	- \$	-	\$ -	\$ -	\$ - :	\$ - \$	- \$	- \$	-   \$	- \$	-   \$	- \$	- \$	-	\$ -	\$	\$
Local Tax Capture	\$ -	\$	- \$	- \$	-	\$ -	\$ -	\$ - :	\$ - \$	- \$	- \$	- 9	- 5	- \$	- \$	- \$	- :	\$ -	\$	\$
Total LBRF Capture																				

Total LBRF Capture

\* Up to five years of capture for LBRF Deposits after eligible activities are reimbursed. May be taken from EGLE & Local TIR only. Footnotes:

- (1) Assumes taxable value increases based on proposed build out, plus 1% annual increases for inflation thereafter. 2025 is the first year of TIF Capture and reimbursements are shown with a one year delay.
- (2) Assumes Millage Rates remain constant.
- (3) Assumes 12yr PA 198 w/out 6 mill SET abatement.
- Total Eligible Activities are \$32,697,754 and current projections show that \$21,798,503 are reimbursed.

	2040	2041	2042	2043	2044	2045	2046	2047	2048	2049	2050	2051	2052	2053	2054	2055	TOTAL
Total State Incremental Revenue	\$ 382,232		\$ 389,921 \$	0,0,02.					,		, , , , ,	426,482 \$	430,750 \$	435,060 \$	439,414	§ 443,812	\$ 10,011,995
State Brownfield Revolving Fund (50% of SET)	\$ (50,166	5) \$ (50,668)	\$ (51,175) \$	(51,688)	(52,205) \$	(52,727) \$	(53,255) \$	(53,788) \$	(54,326)	\$ (54,870) \$	(55,419) \$	- \$	- \$	- \$	- 9	<b>j</b> -	\$ (1,232,594)
State TIR Available for Reimbursement	\$ 332,066	5 \$ 335,389	\$ 338,746 \$	342,136	345,560 \$	349,019 \$	352,512 \$	356,040 \$	359,603	\$ 363,202 \$	366,837 \$	426,482 \$	430,750 \$	435,060 \$	439,414	443,812	\$ 8,779,401
Total Local Incremental Revenue	\$ 690,363	3 \$ 697,273	\$ 704,251 \$	711,300	718,418 \$	725,609 \$	732,871 \$	740,205 \$	747,613	\$ 755,095 \$	762,652 \$	770,284 \$	777,993 \$	785,779 \$	793,643	\$ 801,585	\$ 17,083,413
BRA Administrative Fee (15%)	\$ (160,889	9) \$ (162,499)	\$ (164,126) \$	(165,768)	(167,428) \$	(169,103) \$	(170,796) \$	(172,505) \$	(174,231)	\$ (175,975) \$	(177,736) \$	(179,515) \$	(181,311) \$	(183,126) \$	(184,959)	\$ (186,809)	\$ (4,064,311)
Local TIR Available for Reimbursement	\$ 529,474	\$ 534,773	\$ 540,125 \$	545,531	550,991	556,505 \$	5 562,075 \$	567,700 \$	573,382	\$ 579,120 \$	584,916 \$	590,769 \$	596,682 \$	602,653 \$	608,684	614,775	\$ 13,019,102
Total State & Local TIR Available	\$ 861,539	9 \$ 870,162	\$ 878,871 \$	887,667	896,551	905,524 \$	914,587 \$	923,740 \$	932,985	\$ 942,322 \$	951,752 \$	1,017,251 \$	1,027,431 \$	1,037,713 \$	1,048,098	\$ 1,058,587	\$ 21,798,503
DEVELOPER																	
DEVELOPER Reimbursement Balance	\$ 26,054,033	3 \$ 25,192,493	\$ 24,322,331   \$	23,443,460	\$ 22,555,793   \$	\$ 21,659,242   \$	\$ 20,753,718   \$	19,839,131 \$	18,915,391	\$ 17,982,407   \$	17,040,085 \$	16,088,333   \$	15,071,081   \$	14,043,650 \$	13,005,937	\$ 11,957,838	\$ 11,957,838
MSF Non-Environmental Costs	\$ 15,104,010	0 \$ 14,604,560	\$ 14,100,111 \$	13,590,613	\$ 13,076,015   \$	\$ 12,556,268 \$	\$ 12,031,319 \$	11,501,116 \$	10,965,606	\$ 10,424,738   \$	9,878,456 \$	9,326,707 \$	8,736,988 \$	8,141,367 \$	7,539,785	\$ 6,932,183	
State Tax Reimbursement	\$ 192,505	5 \$ 194,431	\$ 196,377 \$	198,343	\$ 200,328 \$	202,333 \$	204,358 \$	206,403 \$	208,469	\$ 210,555 \$	212,662 \$	247,239 \$	249,714 \$	252,213 \$	254,737	\$ 257,286	\$ 5,089,583
Local Tax Reimbursement	\$ 306,946	5 \$ 310,018	\$ 313,121 \$	316,255	319,420 \$	322,617 \$	325,845 \$	329,106 \$	332,400	\$ 335,727 \$	339,087 \$	342,480 \$	345,907 \$	349,369 \$	352,865	\$ 356,397	\$ 7,547,417
Total MSF Reimbursement Balance	\$ 14,604,560	\$ 14,100,111	\$ 13,590,613 \$	13,076,015	\$ 12,556,268	\$ 12,031,319	\$ 11,501,116 \$	10,965,606 \$	10,424,738	\$ 9,878,456 \$	9,326,707 \$	8,736,988 \$	8,141,367 \$	7,539,785 \$	6,932,183	\$ 6,318,500	
EGLE Environmental Costs	\$ 10,950,022	2 \$ 10,587,933	\$ 10,222,221   \$	9,852,847	\$ 9,479,778 \$	\$ 9,102,974 \$	\$ 8,722,399 \$	8,338,015 \$	7,949,785	\$ 7,557,669 \$	7,161,629 \$	6,761,625 \$	6,334,093 \$	5,902,283 \$	5,466,152	\$ 5,025,656	
State Tax Reimbursement	\$ 139,56	1 \$ 140,958	\$ 142,369 \$	143,793	145,233	146,686 \$	148,154 \$	149,637 \$	151,134	\$ 152,647 \$	154,175 \$	179,242 \$	181,036 \$	182,848 \$	184,678	\$ 186,526	\$ 3,689,818
Local Tax Reimbursement	\$ 222,528	3 \$ 224,755	\$ 227,005 \$	229,277	231,571	233,889 \$	236,230 \$	238,594 \$	240,982	\$ 243,393 \$	245,829 \$	248,289 \$	250,774 \$	253,284 \$	255,818	\$ 258,379	\$ 5,471,685
Total EGLE Reimbursement Balance		3 \$ 10.222,221									6.761.625 \$		5,902,283 \$				
	, , , , , , , , , , , , , , , , , , , ,	7 17/22/21	7 1/00=/011   7	.,,	, ,,,,,,,,,,,,,,,,,,,,,,,,,,,,,,,,,,,,,	, ,,,,,,,,,,,,,,,,,,,,,,,,,,,,,,,,,,,,,	7,222,212	1,111,100   7	1,001,001	, ,,,,,,,,,,,,,,,,,,,,,,,,,,,,,,,,,,,,,	27. 2.17222   7	2,22 1,212   7	c,: c=,=cc   +	7,100,100   7	2,022,000	.,,,,,,,,,,,,,,,,,,,,,,,,,,,,,,,,,,,,,,	$\overline{}$
Local Only Costs	\$	- \$ -	\$ - \$	- 5	\$ - 9	5 - 9	\$ - \\$	- \$	-	\$ - \$	- \$	- \$	- \$	- \$		\$ -	
Local Tax Reimbursement	\$ -	\$ -	\$ - \$			- \$	- \$	- \$	-		- \$	- \$	- \$	- \$		,	\$ -
Total Local Only Reimbursement Balance	\$	- \$ -	\$ - \$	- 5	\$ - 9	5 - 9	- \$	- \$	-	\$ - \$	- \$	- \$	- \$	- \$			<u> </u>
		1	,	,	,	,				, ,,	,	1					
Total Annual Developer Reimbursement	\$ 861,539	9 \$ 870,162	\$ 878,871 \$	887,667	\$ 896,551	\$ 905,524 \$	\$ 914,587 \$	923,740 \$	932,985	\$ 942,322 \$	951,752 \$	1,017,251 \$	1,027,431 \$	1,037,713 \$	1,048,098	\$ 1,058,587	
LOCAL BROWNFIELD REVOLVING FUI	N																
LBRF Deposits *	\$	- \$ -	\$ - \$	- \$	- \$	- \$	5 - \$	- \$	-	\$ - \$	- \$	- \$	- \$	- \$	- 9	\$ -	\$ -
State Tax Capture	\$	-   \$ -	\$ - \$	- 5	\$ - 5	5 - 9	5 - \$	- \$	-	\$ - \$	- \$	- \$	-   \$	- \$	-   :	\$ -	\$ -
Local Tax Capture			\$ - \$				,			\$ - \$	1 1		- \$			·	\$ -
Total LBRF Capture	*	7	, ,	,	,					,		Ψ		- +			-
* Up to five years of capture for LBRF Deposi	t:																
, and a second	-																

only. Footnotes:

(1) Assumes taxable value increases based on plus 1% annual increases for inflation thereaftinger of TIF Capture and reimbursements are strong delay.

activities are reimbursed. May be taken from E

(2) Assumes Millage Rates remain constant.

(3) Assumes 12yr PA 198 w/out 6 mill SET abat Total Eligible Activities are \$32,697,754 and cu show that \$21,798,503 are reimbursed.

# ATTACHMENT G

# **Blight Determination/Facility Confirmation**

Lauren Hood, MCD
Chairperson
Donovan Smith
Vice Chair/Secretary

Marcell R. Todd, Jr. Director

# City of Detroit

### **CITY PLANNING COMMISSION**

208 Coleman A. Young Municipal Center Detroit, Michigan 48226 Phone: (313) 224-6225 Fax: (313) 224-4336 e-mail: cpc@detroitmi.gov Brenda Goss Andrews Kenneth R. Daniels David Esparza, AIA, LEED Ritchie Harrison Gwen Lewis Melanie Markowicz Frederick E. Russell, Jr.

April 22, 2022

Jennifer Kanalos, Director Detroit Brownfield Redevelopment Authority 500 Griswold Street, Suite 2200 Detroit, Michigan 48226

## RE: Former AMC Headquarters Redevelopment Project – 14250 Plymouth Rd.

Attached is the review by staff to the City Planning Commission (as part of the Legislative Policy Division - LPD) of the Brownfield Blight application for the Former AMC Headquarters Redevelopment Project. Staff has reviewed the proposed Brownfield project in light of the criteria for blight as defined in the Brownfield Redevelopment Act, PA 381.

Based on the information submitted, the proposed project appears to meet at least one of the blighted property criteria. As provided in the Act, a property must meet any one of seven criteria listed in Section 2(c). Attached is an "Initial Blighted Determination DBRA Brownfield Redevelopment" form, as well as the "Application for Brownfield Blight Determination" for the subject project.

Please contact Jamie Murphy of our staff with any questions.

Sincerely,

Marcell R. Todd, Jr., Director Jamie Murphy, City Planner

Marvel R. L. S. J.

Attachment

## **Initial Blighted Determination**

# **DBRA Brownfield Redevelopment**

The Brownfield Redevelopment Financing Act (Act 381) is intended to promote the revitalization, redevelopment and reuse of certain properties. These properties can be eligible for inclusion in a brownfield plan if determined to blighted, functionally obsolete or a facility as defined by Act 381.

<u>The Former AMC Headquarters Redevelopment Project</u> is a proposed DBRA brownfield project that will include **twenty-three properties** generally located in the area bounded by the I-96 Freeway, Hubbell Street, Wadsworth Street, and Shirley Avenue.

Blighted property must meet any of several qualifying criteria as determined by the governing body, which include:

- 1. Has been declared a public nuisance in accordance with a local housing, building, plumbing, fire, or other related code or ordinance.
- 2. Is an attractive nuisance to children because of physical condition, use, or occupancy.
- 3. Is a fire hazard or is otherwise dangerous to the safety of persons or property.
- 4. Has had the utilities, plumbing, heating, or sewerage permanently disconnected, destroyed, removed, or rendered ineffective so that the property is unfit for its intended use.
- 5. Is tax reverted property owned by a qualified local governmental unit, by a county, or by the state.
- 6. Is property owned or under control of a land bank fast track authority under the land bank fast track act.
- 7. Has substantial subsurface demolition debris buried on the site so that the property is unfit for its intended use.

The City of Detroit Planning Commission staff has been designated, by approval of City Council resolution on July 29, 2008 to make the initial determination of eligibility of blighted status for properties with that designation that will be included in DBRA brownfield plans.

The City of Detroit Planning Commission staff hereby makes the initial determination the property identified above for inclusion in the proposed brownfield project identified qualifies as blighted according to criterion #6, as defined in Act 381.



# City of Detroit City Planning Commission



# **Application for Brownfield Blight Determination**

To be filled in by Detroit Economic Growth Corporation staff:
Required date of submittal:
(At least 10 days before the Brownfield Authority needs the blight determination from the City Planning
Commission [CPC] and at least 2 days before the initial brownfield review meeting.)

# **Project information**

Applicant name: Northpoint Development

Project name: Former AMC Headquarters Redevelopment Project at 14250 Plymouth Road

Contact person & telephone number/email: Johnny Sweeney, 816.381.2901, <a href="mailto:jsweeney@northpointkc.com">jsweeney@northpointkc.com</a>

### Location:

Describe the general location of the project (including the streets by which it is bounded). Attach a location map of the project (with lot lines) in which at least the following elements are identified: street names, street address numbers, the property/ies included in the project, and property/ies for which a blight determination is being sought.

The eligible property subject to this Plan are comprised of 23 parcels as shown in the attached exhibit.

Brief project description (Response should be limited to the space provided.):

NorthPoint Development is proposing to remove the existing structures and to construct approximately 790,000 square feet of Class A industrial space.

## Instructions for the property information table

In order to be determined blighted, a property must meet <u>any one</u> of seven criteria listed in Section 2(c) of the Brownfield Redevelopment Financing Act (Act 381 of 1996). Those seven criteria are listed by number below, along with a description of the

documentation that must be submitted to demonstrate each criterion. *Note that a property only needs to meet one criterion, not all seven.* 

On the table provided, list the properties for which a blight determination is being sought. In Column 5, list the blight criterion (by number) that applies to each property. In Column 6, list the documentation that has been submitted to demonstrate that blight exists on the subject property.

A blight determination is being sought for all of the parcels on the attached exhibit under Blight criteria 6.

<u>Please note</u>: When their location cannot be confirmed, photographs will not be accepted as the sole determination of the state of buildings or the presence of subsurface demolition debris. All information submitted is subject to verification. CPC staff may conduct site visits to confirm the condition of properties and the presence of blight, as defined by Act 381 of 1996.

Blight criteria: (for the full text of criteria see MCL § 125.2652[2][c])

- 1. Has been declared a public nuisance in accordance with a local housing, building, plumbing, fire, or other related code or ordinance.
  - Documentation: A demolition order by the Detroit City Council. A demolition order would be on file with the Detroit City Clerk.
- 2. Is an attractive nuisance to children because of physical condition, use, or occupancy.
  - Documentation: Statement and supporting evidence from the applicant explaining why the property is an attractive nuisance to children. Attached.
- 3. Is a fire hazard or is otherwise dangerous to the safety of persons or property.
  - Documentation: Copies of existing notices of, or citations for, code violations issued by the Detroit Buildings and Safety Engineering Department (B&SE) or the Detroit Fire Marshal. If the property has not yet been inspected, the applicant may request a special inspection by B&SE or the Fire Marshal. (Note that inspections may result in the issuance of fines and orders to improve or vacate structures on the property.)

4. Has had the utilities, plumbing, heating, or sewerage permanently disconnected, destroyed, removed, or rendered ineffective so that the property is unfit for its intended use.

Documentation: Evidence from DTE Energy and/or the Detroit Water and Sewerage Department.

5. Is tax-reverted property owned by a qualified local governmental unit, by a county, or by this state.

Documentation: The applicant must show that the property is a tax-reverted property. Proof of the tax-reverted status is available from the Wayne County Register of Deeds. Proof of ownership by a qualified local governmental unit may be shown by a deed or listing with the Detroit Planning and Development Department's inventory of City-owned properties.

Is property owned or under the control of a land bank fast track authority under the Land Bank Fast Track Act, whether or not located within a qualified local governmental unit.

Documentation: Evidence that the property is on the inventory of real property of the City of Detroit or Wayne County Land Bank Authorities.

7. Has substantial subsurface demolition debris buried on site so that the property is unfit for its intended use.

Documentation: The presence of subsurface demolition debris must be documented (e.g., boring logs) by a qualified professional (e.g., licensed engineer, environmental consultant, construction management team, etc.).

## Statement

This properties are owned by the land bank.



Adjacent & Contiguous

339 Mark Twain St



August 4, 2021



SEMCOG, EKI CANADA, EKY, HERE, GARMIN, INCREMENT P., Intermap, USGS, METRINASA, EPA, USDA.

Address	Parcel ID	Owner	Qualification
12092 Hubbell	22038858.	Detroit Land Bank	Blighted
Avenue		Authority	
12200 Hubbell	22038860.	Detroit Land Bank	Blighted
Avenue		Authority	
12230 Hubbell	22038861.	Detroit Land Bank	Blighted
Avenue		Authority	
12240 Hubbell	22038862.001	Detroit Land Bank	Blighted
Avenue		Authority	
12250 Hubbell	22038863.001	Detroit Land Bank	Blighted
Avenue		Authority	
12252 Hubbell	22038862.002L	Detroit Land Bank	Blighted
Avenue		Authority	
12264 Hubbell	22038863.002L	Detroit Land Bank	Blighted
Avenue		Authority	
12270 Hubbell	22038864.	Detroit Land Bank	Blighted
Avenue		Authority	
12400 Hubbell	22038866-9	Detroit Land Bank	Blighted
Avenue		Authority	
12603 Mark Twain	22037437.	Detroit Land Bank	Blighted
Street		Authority	
12610 Mark Twain	22036581.	Detroit Land Bank	Blighted or
Street		Authority	Adjacent &
		-	contiguous
12617 Mark Twain	22037436.	Detroit Land Bank	Blighted
Street		Authority	
12619 Mark Twain	22037435.	Detroit Land Bank	Blighted
Street		Authority	
12625 Mark Twain	22037434.	Detroit Land Bank	Blighted
Street		Authority	
12638 Mark Twain	22036585.	Detroit Land Bank	Blighted or
Street		Authority	Adjacent &
10 (00 ) ( 1 77 )	22027122001	-	contiguous
12639 Mark Twain	22037433.001	Detroit Land Bank	Blighted
Street	22026506.07	Authority	D1: 1 . 1
12644 Mark Twain	22036586-97	Detroit Land Bank	Blighted or
Street		Authority	Adjacent &
12101 (44)	22020551 2	-	contiguous
12101 Strathmoor	22038551-2	Detroit Land Bank	Blighted
Street	22029550	Authority Detroit Land Bank	Diahad
12111 Strathmoor	22038550.	Authority	Blighted
Street 12121 Strathmoor	22038549.	Detroit Land Bank	Blighted
Street	44030347.	Authority	Diigiticu
12187 Strathmoor	22038546.	Detroit Land Bank	Blighted
Street	22030370.	Authority	Dugmed
12600 Strathmoor	22037698.	Detroit Land Bank	Blighted
Street	2203/070.	Authority	Dugined
12610 Strathmoor	22037699-710	Detroit Land Bank	Blighted
Street	2203/079-/10	Authority	Diigitted
Bucci		Aumority	

## ALTA COMMITMENT FOR TITLE INSURANCE

Issued By:



Commitment Number:

GLT2101029 Revision 1

#### **NOTICE**

**IMPORTANT - READ CAREFULLY:** THIS COMMITMENT IS AN OFFER TO ISSUE ONE OR MORE TITLE INSURANCE POLICIES. ALL CLAIMS OR REMEDIES SOUGHT AGAINST THE COMPANY INVOLVING THE CONTENT OF THIS COMMITMENT OR THE POLICY MUST BE BASED SOLELY IN CONTRACT.

THIS COMMITMENT IS NOT AN ABSTRACT OF TITLE, REPORT OF THE CONDITION OF TITLE, LEGAL OPINION, OPINION OF TITLE, OR OTHER REPRESENTATION OF THE STATUS OF TITLE. THE PROCEDURES USED BY THE COMPANY TO DETERMINE INSURABILITY OF THE TITLE, INCLUDING ANY SEARCH AND EXAMINATION, ARE PROPRIETARY TO THE COMPANY, WERE PERFORMED SOLELY FOR THE BENEFIT OF THE COMPANY, AND CREATE NO EXTRACONTRACTUAL LIABILITY TO ANY PERSON, INCLUDING A PROPOSED INSURED.

THE COMPANY'S OBLIGATION UNDER THIS COMMITMENT IS TO ISSUE A POLICY TO A PROPOSED INSURED IDENTIFIED IN SCHEDULE A IN ACCORDANCE WITH THE TERMS AND PROVISIONS OF THIS COMMITMENT. THE COMPANY HAS NO LIABILITY OR OBLIGATION INVOLVING THE CONTENT OF THIS COMMITMENT TO ANY OTHER PERSON.

#### COMMITMENT TO ISSUE POLICY

Subject to the Notice; Schedule B, Part I-Requirements; Schedule B, Part II-Exceptions; and the Commitment Conditions, Chicago Title Insurance Company, a Florida corporation (the "Company"), commits to issue the Policy according to the terms and provisions of this Commitment. This Commitment is effective as of the Commitment Date shown in Schedule A for each Policy described in Schedule A, only when the Company has entered in Schedule A both the specified dollar amount as the Proposed Policy Amount and the name of the Proposed Insured.

If all of the Schedule B, Part I-Requirements have not been met within one hundred eighty (180) days after the Commitment Date, this Commitment terminates and the Company's liability and obligation end.

Chicago Title Insurance Company

By:

Randy Quirk, President

Attest:

Marjorie Nemzura, Secretary

Marjorie Nemzura, Secretary

This page is only a part of a 2016 ALTA® Commitment for Title Insurance issued by Chicago Title Insurance Company. This Commitment is not valid without the Notice; the Commitment to Issue Policy; the Commitment Conditions; Schedule A; Schedule B, Part I-Requirements; Schedule B, Part II-Exceptions; and a counter-signature by the Company or its issuing agent that may be in electronic form.

Copyright American Land Title Association. All rights reserved.



## Transaction Identification Data for reference only:

ISSUING OFFICE:	FOR SETTLEMENT INQUIRIES, CONTACT:		
Title Officer: Ann Schafer Chicago Title Insurance Company 1050 Wilshire Drive, Suite 310 Troy, MI 48084 Phone: 248-816-3812 Fax: 248-649-1626	Escrow Officer: Randi K. Canon Kansas City Commercial CTIC LLC 6700 College Boulevard, Suite 300 Overland Park, KS 66211 Main Phone: (913)451-1026 Main Fax: (913)345-1573		
Main Phone: (248)649-1555	Email: randi,canon@ctt.com		
Email: Ann.Schafer@fnf.com	Escrow No.: KCC213018-RC		

Order Number: GLT2101029

Property Address: 12400 Strathmoor St, Detroit, MI 48227

12311 Mark Twain St. MI 12400 Hubbell St, MI 12270 Hubbell St, MI 12264 Hubbell St, MI 12250 Hubbell St, MI 12252 Hubbell St, MI 12200 Hubbell St, MI 12269 Strathmoor St, MI 12251 Strathmoor St, MI 12201 Strathmoor St, MI 12245 Mark Twain St, MI 12187 Strathmoor St, MI 12092 Hubbell St. MI 12121 Strathmoor St. MI 12111 Strathmoor St. MI 12101 Strathmoor St. MI 11675 Mark Twain St. MI 12310 Mark Twain St, MI 12300 Mark Twain St, MI 14250 Plymouth Rd, MI 12610 Strathmoor St, MI 12600 Strathmoor St, MI 12639 Mark Twain St, MI 12625 Mark Twain St, MI 12619 Mark Twain St, MI 12617 Mark Twain St, MI 12603 Mark Twain St, MI 12644 Mark Twain St, MI 12638 Mark Twain St. MI 12610 Mark Twain St. MI 14310 Fullerton St. MI 12240 Hubbell St. MI 14306 Fullerton St, MI

## **Project Name:**

## **SCHEDULE A**

This page is only a part of a 2016 ALTA® Commitment for Title Insurance issued by Chicago Title Insurance Company. This Commitment is not valid without the Notice; the Commitment to Issue Policy; the Commitment Conditions; Schedule B, Part I-Requirements; Schedule B, Part II-Exceptions; and a counter-signature by the Company or its issuing agent that may be in electronic form.

## Copyright American Land Title Association. All rights reserved.

12230 Hubbell St, MI



#### **SCHEDULE A**

(continued)

- 1. Commitment Date: November 5, 2021 at 08:00 AM
- 2. Policy to be issued:
  - (a) ALTA Owner's Policy 2006

Proposed Insured: NORTHPOINT DEVELOPMENT, LLC, a Missouri limited liability company

Proposed Policy Amount: \$2,000,000.00

3. The estate or interest in the Land described or referred to in this Commitment is:

Fee Simple

4. The Title is, at the Commitment Date, vested in:

Detroit Land Bank Authority (as to Parcel 1)

City of Detroit (as to Parcel 2);

The Detroit Land Bank Authority (as to Parcel 3)

Detroit Land Bank Authority (as to Parcel 4)

The Detroit Land Bank Authority (as to Parcel 5)

The Detroit Land Bank Authority (as to Parcel 6)

Joseph Greene (as to Parcel 7)

Detroit Land Bank Authority (as to Parcel 8)

Detroit Land Bank Authority (as to Parcels 9 and 10)

The Detroit Land Bank Authority (as to Parcel 11)

The Detroit Land Bank Authority (as to Parcel 12)

The Detroit Land Bank Authority (as to Parcel 13);

Detroit Land Bank Authority (as to Parcel 14);

Detroit Land Bank Authority (as to Parcel 15);

Detroit Land Bank Authority (as to Parcel 16);

City of Detroit, Planning and Development Department (as to Parcel 17);

City of Detroit, a Michigan municipal corporation (as to Parcels 18, 33, 34 and 35);

This page is only a part of a 2016 ALTA® Commitment for Title Insurance issued by Chicago Title Insurance Company. This Commitment is not valid without the Notice; the Commitment to Issue Policy; the Commitment Conditions; Schedule A; Schedule B, Part I-Requirements; Schedule B, Part II-Exceptions; and a counter-signature by the Company or its issuing agent that may be in electronic form.

Copyright American Land Title Association. All rights reserved.



#### **SCHEDULE A**

(continued)

City of Detroit Brownfield Redevelopment Authority, and recorded as City of Detroit Brownfield Development Authority, (as to Parcel 19);

City of Detroit, Planning and Development Department (as to Parcel 20);

Detroit Land Bank Authority (as to Parcel 21);

Detroit Land Bank Authority (as to Parcel 22);

Detroit Land Bank Authority (as to Parcel 23);

Detroit Land Bank Authority (as to Parcel 24);

Detroit Land Bank Authority (as to Parcel 25);

Detroit Land Bank Authority (as to Parcel 26);

Detroit Land Bank Authority (as to Parcel 27);

Detroit Land Bank Authority (as to Parcels 28 and 29)

Detroit Land Bank Authority (as to Parcels 30, 31)

City of Detroit, Planning and Development Department (as to Parcel 32)

5. The Land is described as follows:

SEE EXHIBIT "A" ATTACHED HERETO AND MADE A PART HEREOF

**END OF SCHEDULE A** 

This page is only a part of a 2016 ALTA® Commitment for Title Insurance issued by Chicago Title Insurance Company. This Commitment is not valid without the Notice; the Commitment to Issue Policy; the Commitment Conditions; Schedule B, Part I-Requirements; Schedule B, Part II-Exceptions; and a counter-signature by the Company or its issuing agent that may be in electronic form.

Copyright American Land Title Association. All rights reserved.



## **Legal Description**

Land situated in the City of Detroit, County of Wayne and State of Michigan, described as follows:

#### Parcel 1:

The North 66 feet of Lot 2, Frischkorn's Grand River Farms, according to the recorded plat thereof, as recorded in Liber 39 of Plats, Page 64, Wayne County Records.

#### Parcel 2:

The North 40 feet of South 132 feet of Lot 2, Frischkorn's Grand River Farms, according to the recorded plat thereof, as recorded in Liber 39 of Plats, Page 64, Wayne County Records.

#### Parcel 3:

The North 46 feet of South 92 feet of Lot 2, Frischkorn's Grand River Farms, according to the recorded plat thereof, as recorded in Liber 39 of Plats, Page 64, Wayne County Records.

#### Parcel 4:

The South 46 feet of Lot 2, Frischkorn's Grand River Farms, according to the recorded plat thereof, as recorded in Liber 39 of Plats, Page 64, Wayne County Records.

#### Parcel 5:

The North 84 feet of Lot 3, Frischkorn's Grand River Farms, according to the recorded plat thereof, as recorded in Liber 39 of Plats, Page 64, Wayne County Records.

#### Parcel 6:

The South 48 feet of the North 132 feet of Lot 3, Frischkorn's Grand River Farms, according to the recorded plat thereof, as recorded in Liber 39 of Plats, Page 64, Wayne County Records.

#### Parcel 7:

The North 53.5 feet of the South 107 feet of Lot 3, Frischkorn's Grand River Farms, according to the recorded plat thereof, as recorded in Liber 39 of Plats, Page 64, Wayne County Records.

#### Parcel 8:

The South 53.5 feet of Lot 3, Frischkorn's Grand River Farms, according to the recorded plat thereof, as recorded in Liber 39 of Plats, Page 64, Wayne County Records.

This page is only a part of a 2016 ALTA® Commitment for Title Insurance issued by Chicago Title Insurance Company. This Commitment is not valid without the Notice; the Commitment to Issue Policy; the Commitment Conditions; Schedule B, Part I-Requirements; Schedule B, Part II-Exceptions; and a counter-signature by the Company or its issuing agent that may be in electronic form.

## Copyright American Land Title Association. All rights reserved.



## **Legal Description**

#### Parcel 9:

The North 57.33 feet of the South 123.33 feet of Lot 4, Frischkorn's Grand River Farms, according to the recorded plat thereof, as recorded in Liber 39 of Plats, Page 64, Wayne County Records.

#### Parcel 10:

The North 40 feet of Lot 15, Frischkorn's Grand River Farms, according to the recorded plat thereof, as recorded in Liber 39 of Plats, Page 64, Wayne County Records.

#### Parcel 11:

The North 45.5 feet of the South 119.5 feet of Lot 15, Frischkorn's Grand River Farms, according to the recorded plat thereof, as recorded in Liber 39 of Plats, Page 64, Wayne County Records.

#### Parcel 12:

The North 37 feet of the South 74 feet of Lot 15, Frischkorn's Grand River Farms, according to the recorded plat thereof, as recorded in Liber 39 of Plats, Page 64, Wayne County Records.

## Parcel 13:

The South 37 feet of Lot 15, Frischkorn's Grand River Farms, according to the recorded plat thereof, as recorded in Liber 39 of Plats, Page 64, Wayne County Records.

## Parcel 14:

The South 53.5 feet of Lot 16, Frischkorn's Grand River Farms, according to the recorded plat thereof, as recorded in Liber 39 of Plats, Page 64, Wayne County Records.

#### Parcel 15:

The North 44 feet of South 132 feet of Lot 17, Frischkorn's Grand River Farms, according to the recorded plat thereof, as recorded in Liber 39 of Plats, Page 64, Wayne County Records.

#### Parcel 16:

This page is only a part of a 2016 ALTA® Commitment for Title Insurance issued by Chicago Title Insurance Company. This Commitment is not valid without the Notice; the Commitment to Issue Policy; the Commitment Conditions; Schedule B, Part I-Requirements; Schedule B, Part II-Exceptions; and a counter-signature by the Company or its issuing agent that may be in electronic form.

## Copyright American Land Title Association. All rights reserved.



## **Legal Description**

The South 44 feet of Lot 17, Frischkorn's Grand River Farms, according to the recorded plat thereof, as recorded in Liber 39 of Plats, Page 64, Wayne County Records.

#### Parcel 17:

Lot 36 and parts of Lots 19, 20 and 35, and the South quarter of vacated Foley Avenue (60 feet wide), adjacent to said Lot 36 and that part of Lot 19, Frischkorn's Grand River Farms, according to the recorded plat thereof, as recorded in Liber 39 of Plats, Page 64, Wayne County Records, described as: Beginning at the intersection of the West line of Mark Twain Avenue (60 feet wide), and the North line of Foley Avenue (60 feet wide), as opened; Thence along said North line, South 89 degrees 54 minutes 45 seconds West, 264.52 feet to the East line of Strathmore Avenue (66 feet wide); Thence along said East line, North 0 degrees 07 minutes 09 seconds West, 125.10 feet; Thence North 89 degrees 45 minutes 06 seconds East, 132.00 feet; Thence North 0 degrees 25 minutes 40 seconds West, 18.06 feet to the wall of an existing building; Thence along said wall, South 89 degrees 54 minutes 45 seconds West, 1.04 feet to the wall of another existing building; Thence along said building wall, North 0 degrees 24 minutes 0 seconds West 185.30 feet to a jog in said wall; Thence along said jog in wall, North 89 degrees 26 minutes 31 seconds West, 9.38 feet to a jog in said wall; Thence along said jog in wall, North 0 degrees 29 minutes 39 seconds West, 47.63 feet to the centerline of vacated Foley Avenue; Thence along said centerline, North 89 degrees 54 minutes 45 seconds East, 144.47 feet to the West line of Mark Twain; Thence along said West line, South 0 degrees 05 minutes 15 seconds East, 376.56 feet to the point of beginning.

## Parcel 18:

Lot 34 and Lot 21, Frischkorn's Grand River Farms, according to the recorded plat thereof, as recorded in Liber 39 of Plats, Page 64, Wayne County Records.

#### Parcel 19:

Lots 22 through 24, and Lots 31 through 33, and vacant Wadsworth Avenue and adjacent said lots, Frischkorn's Grand River Farms, according to the recorded plat thereof, as recorded in Liber 39 of Plats, Page 64, Wayne County Records.

#### ALSO.

Lots 44 through 58, and Lots 72 through 86, and vacated alleys adjacent to said lots, New Plymouth Road Subdivision, according to the recorded plat thereof, as recorded in Liber 46, Page 93 of Plats, Wayne County Records.

## Parcel 20:

Lots 37 and 38 and part of Lot 39 and vacated Foley Avenue, Strathmoor Avenue and Mark Twain Avenue Frischkorn's Grand River Farms, according to the recorded plat thereof, as recorded in Liber 39 of Plats, Page 64, Wayne County Records, described as: beginning at a point on the Westerly right-of-way line of Mark Twain Avenue (60 feet wide) and the center line of vacated Foley Avenue (60 feet wide), said point being distant North 00 degrees 05 minutes 15 seconds West, 376.56 feet from the intersection of the Westerly line of Mark Twain Avenue (60 feet wide) and the Northerly line of

This page is only a part of a 2016 ALTA® Commitment for Title Insurance issued by Chicago Title Insurance Company. This Commitment is not valid without the Notice; the Commitment to Issue Policy; the Commitment Conditions; Schedule B, Part I-Requirements; Schedule B, Part II-Exceptions; and a counter-signature by the Company or its issuing agent that may be in electronic form.

## Copyright American Land Title Association. All rights reserved.

## **Legal Description**

Foley Avenue, opened (60 feet wide); thence South 89 degrees 54 minutes 45 seconds West, 144.47 feet; thence North 00 degrees 29 minutes 39 seconds West, 29.19 feet; thence South 89 degrees 54 minutes 45 seconds West, 161.13 feet; thence North 00 degrees 32 minutes 09 seconds West, 64.21 feet; thence South 89 degrees 55 minutes 00 seconds West, 123.00 feet, thence North 00 degrees 15 minutes 00 seconds East, 40.91 feet; thence South 89 degrees 55 minutes 00 seconds West, 0.70 feet; thence North 00 degrees 15 minutes 00 seconds East, 40.23 feet; thence North 89 degrees 04 minutes 46 seconds West, 31.71 feet; thence North 00 degrees 11 minutes 51 seconds East, 39.20 feet; thence North 89 degrees 18 minutes 43 seconds West, 1.82 feet; thence North 00 degrees 07 minutes 09 seconds West, 34.40 feet to the South line of the Chesapeake and Ohio Railroad; thence along said South line, North 89 degreed 45 minutes 18 seconds East, 495.87 feet to the 33 foot line of Mark Twain Avenue (vacated); thence along said line of vacated Mark Twain Avenue, South 00 degrees 05 minutes 15 seconds East, 220.09 feet; thence South 89 degrees 54 minutes 45 seconds West, 33.00 feet; thence South 00 degrees 05 minutes 15 seconds East, 30.00 feet to the point of beginning.

#### Parcel 21:

Lot 63, and the South 28.45 feet on West line, being the South 106.72 feet on the East line of Lots 60 through 62, Strathmoor Subdivision, according to the recorded plat thereof, as recorded in Liber 32 of Plats, Page 22, Wayne County Records.

#### Parcel 22:

Lot 64, Strathmoor Subdivision, according to the recorded plat thereof, as recorded in Liber 32 of Plats, Page 22, Wayne County Records.

#### Parcel 23:

All that part of Lots 65, 66, and 67, Schoolcraft Subdivision Number 2 of part of the West One-Half (W 1/2) of the Northeast One-Quarter (NE 1/4) of Section 30, Town 1 South, Range 11 East, City of Detroit, Wayne County, Michigan, as recorded in Liber 30, page 90 of Plats, Wayne County Records, which lies Southeasterly of a line described as: Commencing at the Southeast corner of said Lot 65; Thence North 01 degrees 39 minutes 32 seconds West along the East lot line 20.33 feet to the point of beginning; Thence South 63 degrees 16 minutes 35 seconds West to the West lot line of said Lot 66, which is 3.56 feet North of the Southwest corner of said Lot 66 and the point of ending.

## Also Described on Tax Rolls As:

The South 53.33 feet on the East line, being 3.56 feet on the West line of Lots 65 and 66, Also a triangular part of Lot 67, being West 35.81 feet on the North line, and North 16.75 feet on the West line, Schoolcraft Subdivision No. 2, Liber 30, Page 90 of Plats.

#### Parcel 24:

Lot 68, Schoolcraft Subdivision No. 2, according to the recorded plat thereof, as recorded in Liber 30 of Plats, Page 90, Wayne County Records.

#### Parcel 25:

This page is only a part of a 2016 ALTA® Commitment for Title Insurance issued by Chicago Title Insurance Company. This Commitment is not valid without the Notice; the Commitment to Issue Policy; the Commitment Conditions; Schedule A; Schedule B, Part I-Requirements; Schedule B, Part II-Exceptions; and a counter-signature by the Company or its issuing agent that may be in electronic form.

## Copyright American Land Title Association. All rights reserved.



## **Legal Description**

Lot 69, Schoolcraft Subdivision No. 2, according to the recorded plat thereof, as recorded in Liber 30 of Plats, Page 90, Wayne County Records.

#### Parcel 26:

The North 17.5 feet of Lot 70, Schoolcraft Subdivision No. 2, according to the recorded plat thereof, as recorded in Liber 30 of Plats, Page 90, Wayne County Records.

#### Parcel 27:

Lot 71, and the South 17.5 feet of Lot 70, Schoolcraft Subdivision No. 2, according to the recorded plat thereof, as recorded in Liber 30 of Plats, Page 90, Wayne County Records.

#### Parcel 28:

Lot 72, Schoolcraft Subdivision No. 2, according to the recorded plat thereof, as recorded in Liber 30 of Plats, Page 90, Wayne County Records.

#### Parcel 29:

Lot 73, Schoolcraft Subdivision No. 2, according to the recorded plat thereof, as recorded in Liber 30 of Plats, Page 90, Wayne County Records.

#### Parcel 30:

Lot 77, Schoolcraft Subdivision No. 2, according to the recorded plat thereof, as recorded in Liber 30 of Plats, Page 90, Wayne County Records.

#### Parcel 31:

Lot 78, Schoolcraft Subdivision No. 2, according to the recorded plat thereof, as recorded in Liber 30 of Plats, Page 90, Wayne County Records.

#### Parcel 32:

Beginning at a point in the center line of Fullerton Avenue, said point being North 89 degrees 45 minutes East, 193.00 feet and due South 33.0 feet from an iron pipe located at the Northeast corner of Fullerton and Mark Twain Avenues, said point of beginning being also the Southeast corner of Schoolcraft Subdivision No. 2 of part of the West half of Northeast quarter of Section 30, Town 1 South, Range 11 East, Greenfield Township, Liber 30 on Page 90 of Plats, Wayne County Records, running thence due North along the Easterly line of said Subdivision, 324.76 feet to a point; Thence North 70 degrees 48 minutes East along the Southerly line of said Subdivision 37.06 feet to a point; Thence North 77 degrees 45 minutes 30 seconds East 76.74 feet to a point; Thence North 69 degrees 23 minutes 30 seconds East, 50.29 feet to a point; Thence

This page is only a part of a 2016 ALTA® Commitment for Title Insurance issued by Chicago Title Insurance Company. This Commitment is not valid without the Notice; the Commitment to Issue Policy; the Commitment Conditions; Schedule B, Part I-Requirements; Schedule B, Part II-Exceptions; and a counter-signature by the Company or its issuing agent that may be in electronic form.

## Copyright American Land Title Association. All rights reserved.



## **Legal Description**

due South 370.23 feet to a point in the center line of Fullerton Avenue; Thence South 89 degrees 45 minutes West along said center line of Fullerton Avenue 157.07 feet to the point of beginning, being a part of the Northeast 1/4 of Section 30, Town 1 South, Range 11 East.

#### Parcel 33:

That part of the Southeast 1/4 of Section 30, Town 1 South, Range 11 East, described as beginning at a point at the intersection of the Easterly platted right-of-way line of Mark Twain Avenue (33 feet wide) and the projections of the Northerly line of vacated Foley Avenue (60 feet wide) said point being distant North 00 degrees 05 minutes 15 seconds West 406.56 feet and North 89 degrees 45 minutes 18 seconds East 33.00 feet from the intersection of the West line of Mark Twain Avenue (60 feet wide) and the North line of Foley Avenue (60 feet wide) as opened; Thence North 00 degrees 05 minutes 15 seconds West 220.09 feet to the Southerly line of the Chesapeake and Ohio Railroad right-of-way; Thence North 89 degrees 45 minutes 18 seconds East 27.00 feet to a point at the Easterly right-of-way line of Vacated Mark Twain Avenue (recorded as vacated Foley Avenue) (60 feet wide) on the said Railroad right-of-way; Thence North 89 degrees 42 minutes 15 seconds East, 49.01 feet along the South line of the Chesapeake and Ohio Railroad right-of-way, also being the North line of the Bormans Property; Thence South 00 degrees 17 minutes 45 seconds East 28.81 feet; Thence 132.84 feet along an arc of a non tangent curve to the right, also being the South right-of-way line of the Chesapeake and Ohio Railroad, whose central angle is 10 degrees 37 minutes 08 seconds and a radius of 716.79 feet and whose chord bears South 68 degrees 40 minutes 53 seconds East 132.55 feet; Thence 193.61 feet along an arc of a non tangent curve to the left whose central angle is 18 degrees 48 minutes 05 seconds, radius of 590.00 feet, and whose chord bears South 41 degrees 57 minutes 51 seconds West 192.74 feet: Thence South 89 degrees 54 minutes 45 seconds West 70.52 feet to the point of beginning.

#### Parcel 34:

Part of the Southeast quarter of Section 30, Town 1 South, Range 11 East; described as beginning at a point in East Line of Mark Twain Avenue(60 feet wide) distant North 00 degrees 07 minutes 55 seconds West 1200 feet from intersection of North line of Plymouth Road (103 feet wide); Thence North 00 degrees 07 minutes 55 seconds West 649.19 feet; Thence South 89 degrees 54 minutes 45 seconds West 27 feet; Thence North 00 degrees 05 minutes 15 seconds West 406.56 feet; Thence North 89 degrees 54 minutes 45 seconds East 70.52 feet; Thence on a curve to the right 193.61 feet, with a radius of 590 feet whose chord bears North 41 degrees 57 minutes 51 seconds East 194.74 feet; Thence on a curve to the right 792.56 feet, with a radius is 716.79 feet; whose chord bears South 31 degrees 44 minutes 29 seconds East 752.80 feet; Thence South 00 degrees 03 minutes 55 seconds East 558.58 feet; Thence South 89 degrees 58 minutes 05 seconds West 566.54 feet to the point of beginning.

#### Parcel 35:

Part of the Southeast 1/4 of Section 30, Town 1 South, Range 11 East, described as follows: Beginning at a point in the East line of Mark Twain (60 feet wide) 60 feet Northerly along said line from South line of said Section; Thence North 00 degrees 07 minutes 55 seconds West, 1200 feet; Thence North 89 degrees 58 minutes 05 seconds East, 566.54 feet; Thence South 00 degrees 03 minutes 55 seconds East, 1200 feet; Thence Westerly along the North line of Plymouth Rd, 565.14 feet to the Point of Beginning.

This page is only a part of a 2016 ALTA® Commitment for Title Insurance issued by Chicago Title Insurance Company. This Commitment is not valid without the Notice; the Commitment to Issue Policy; the Commitment Conditions; Schedule B, Part I-Requirements; Schedule B, Part II-Exceptions; and a counter-signature by the Company or its issuing agent that may be in electronic form.

## Copyright American Land Title Association. All rights reserved.



# ATTACHMENT H

# **Incentives Chart**



## COUNCIL PRESIDENT BRENDA JONES

## **INCENTIVE INFORMATION CHART**

Project Type	Incentive Type	<b>Investment Amount</b>	District
Industrial	Brownfield TIF and	\$72.1 million	7
	PA 198		

Jobs Available									
Construction			Post Construction						
Professional	Non-	Skilled	Non-	Professional	Non-	Skilled	Non-		
	Professional	Labor	Skilled		Professional	Labor	Skilled		
			Labor				Labor		
6	4	80	10	50	100	100	100		

- 1. What is the plan for hiring Detroiters?
  - The Developer's contractor will work with local trades and the landlord will work with tenants and the City of Detroit to help facilitate and ensure that local hiring practices are implemented.
- 2. Please give a detailed description of the jobs available as listed in the above chart, i.e.: job type, job qualifications, etc.
  - Available jobs will include professional and non-professional office and administrative positions as well as skilled and non-skilled warehouse/shop labor. The above estimates are based on past tenant placement but may vary depending on final tenant mix.

Construction trade contractors include carpenters, laborers, operators, roofers, plumbers, electricians, and landscapers. There will be approximately 100 construction positions during the duration of construction with additional indirect support positions.

- 3. Will this development cause any relocation that will create new Detroit residents?
  - Given the scope of the Project, it is unknown whether or not it will result in the creation of new Detroit residents. However, the Project will provide new industrial space for tenant growth and expansion and it is anticipated that it will act as a draw for employees that may currently be living outside of the City.
- 4. Has the developer reached out to any community groups to discuss the project and/or any potential jobs?
  - The developer has reached out and discussed the project with members of the community and is in the process of assembling additional support letters from the parties.

- 5. When is the construction slated to begin?
  - Construction is anticipated to begin between the fourth quarter of 2022 and the first quarter of 2023.
- 6. What is the expected completion date of construction?
  - Construction of the overall Project is expected to be completed within approximately 18 months following construction commencement.

<sup>\*</sup>Please contact Linda Wesley at (313) 628-2993 or <a href="wesleyl@detroitmi.gov">wesleyl@detroitmi.gov</a> to schedule a date to attend the Skilled Trades Task Force.